Appendix B10 Junction Systems Design





BUSCONNECTS DUBLIN CORE BUS CORRIDORS INFRASTRUCTURE WORKS

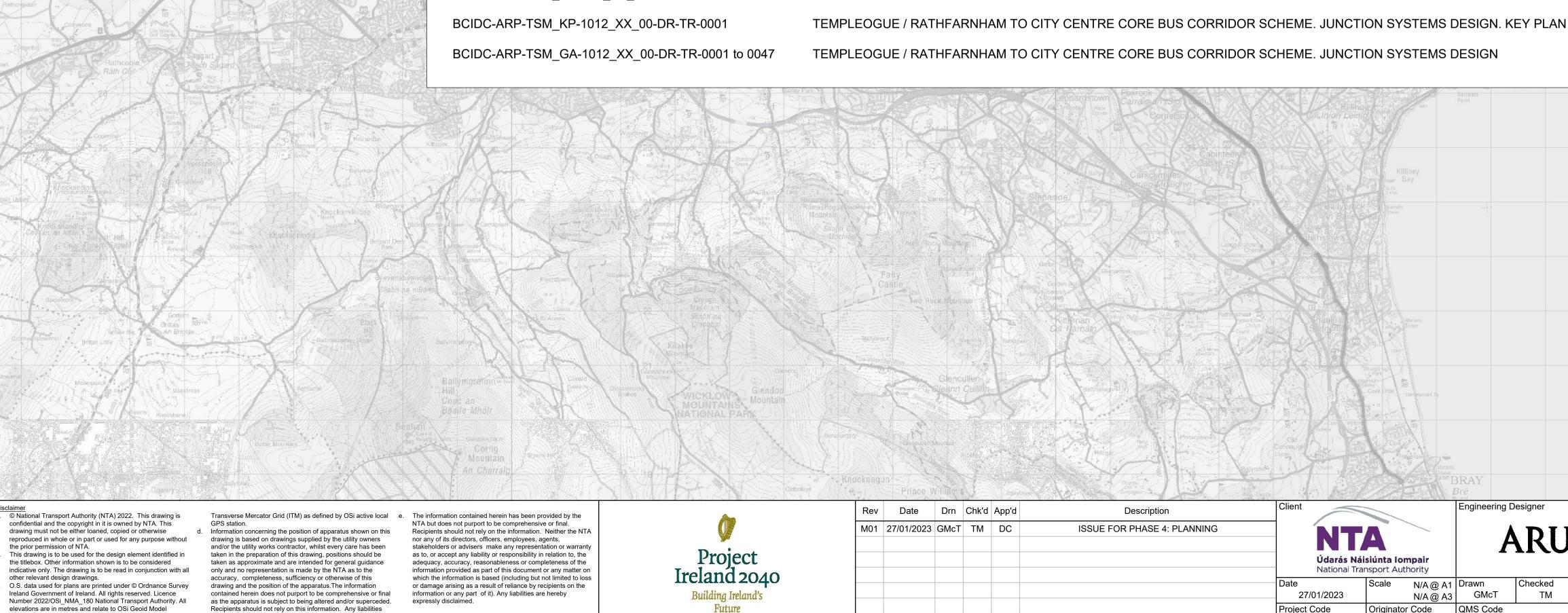
TEMPLEOGUE / RATHFARNHAM TO CITY CENTRE CORE BUS CORRIDOR SCHEME

DRAWING SERIES NUMBER(S)

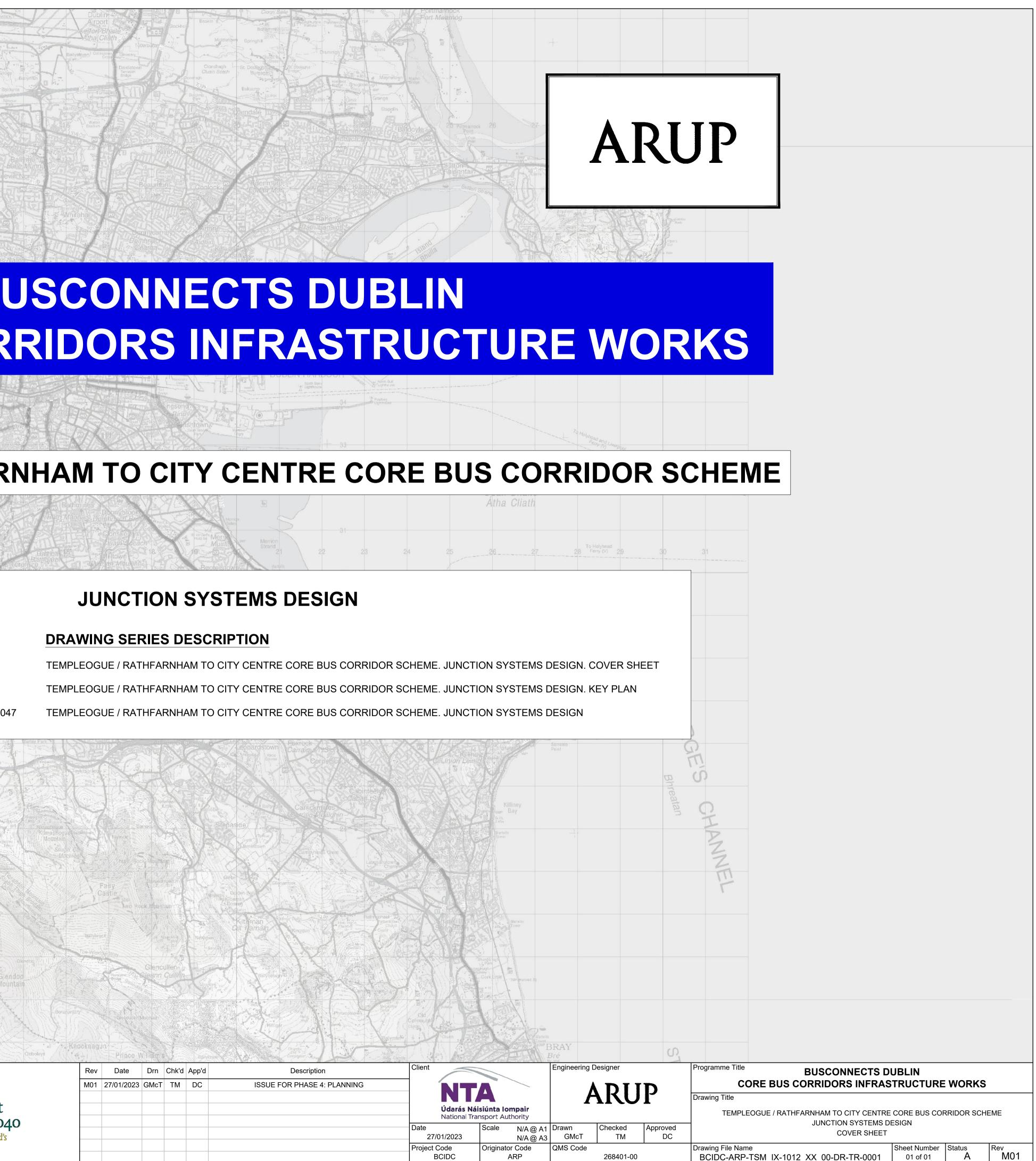
BCIDC-ARP-TSM_IX-1012_XX_00-DR-TR-0001

(OSGM15) Malin Head. All Co-ordinates are in Irish

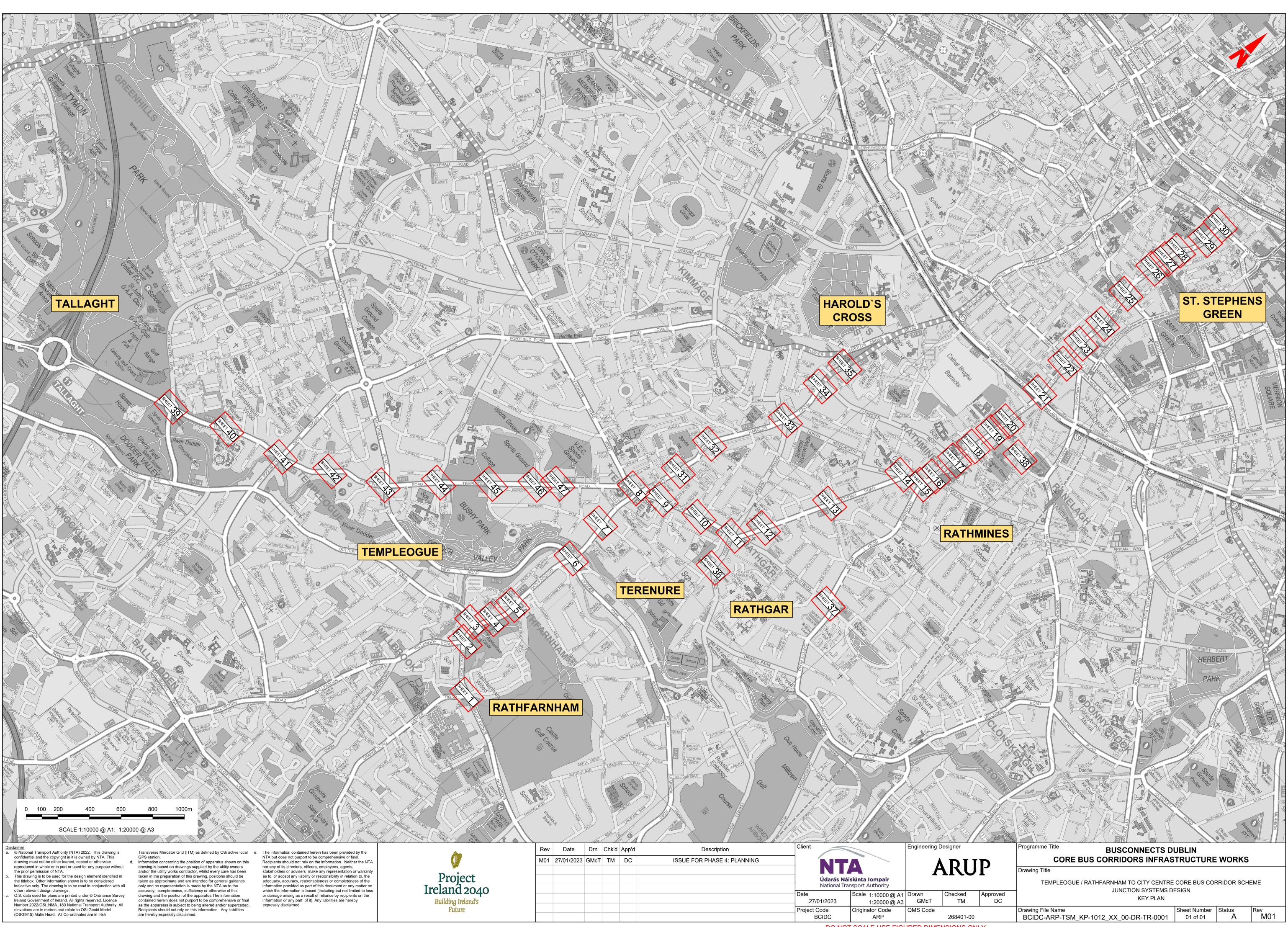
are hereby expressly disclaimed.

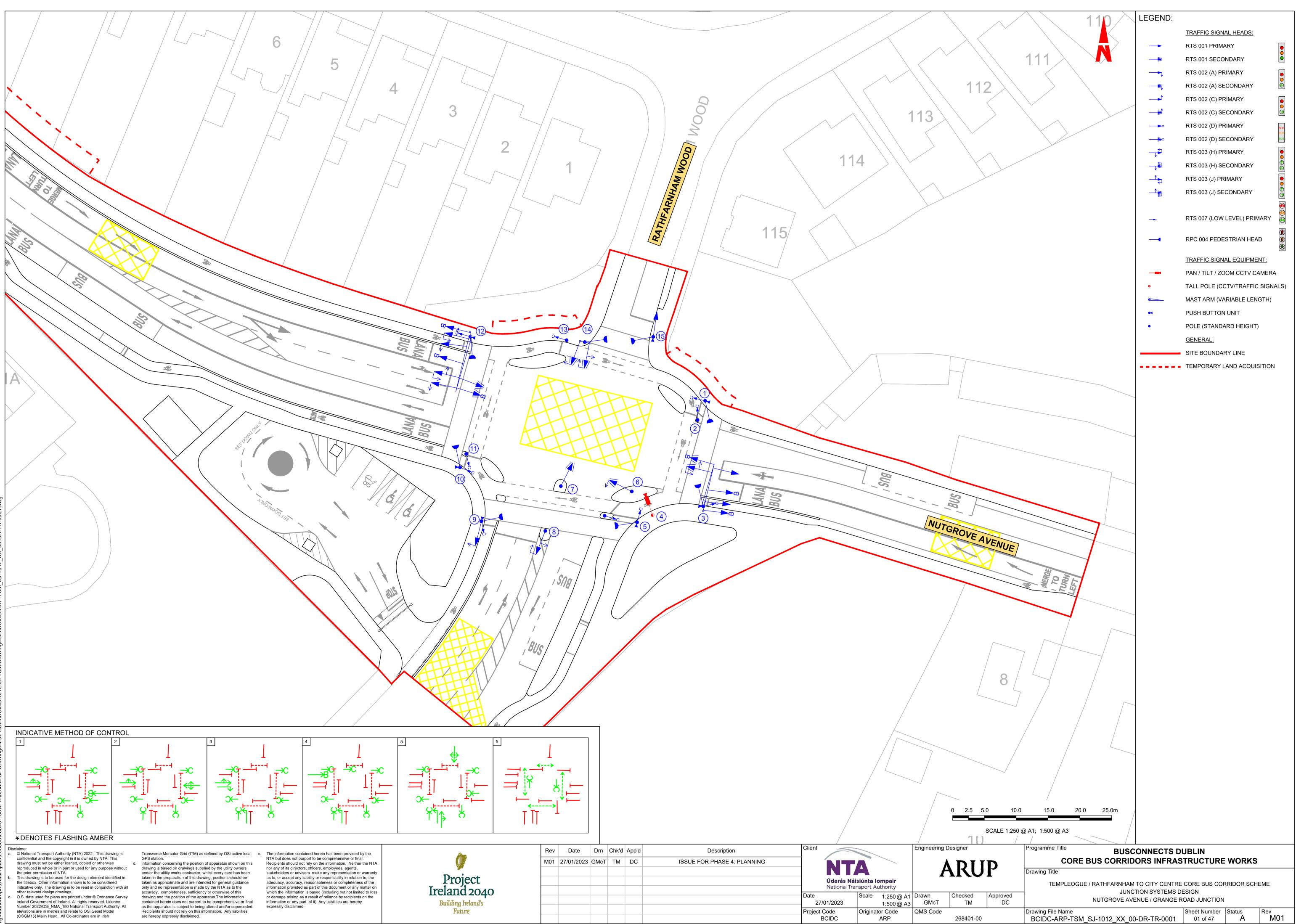


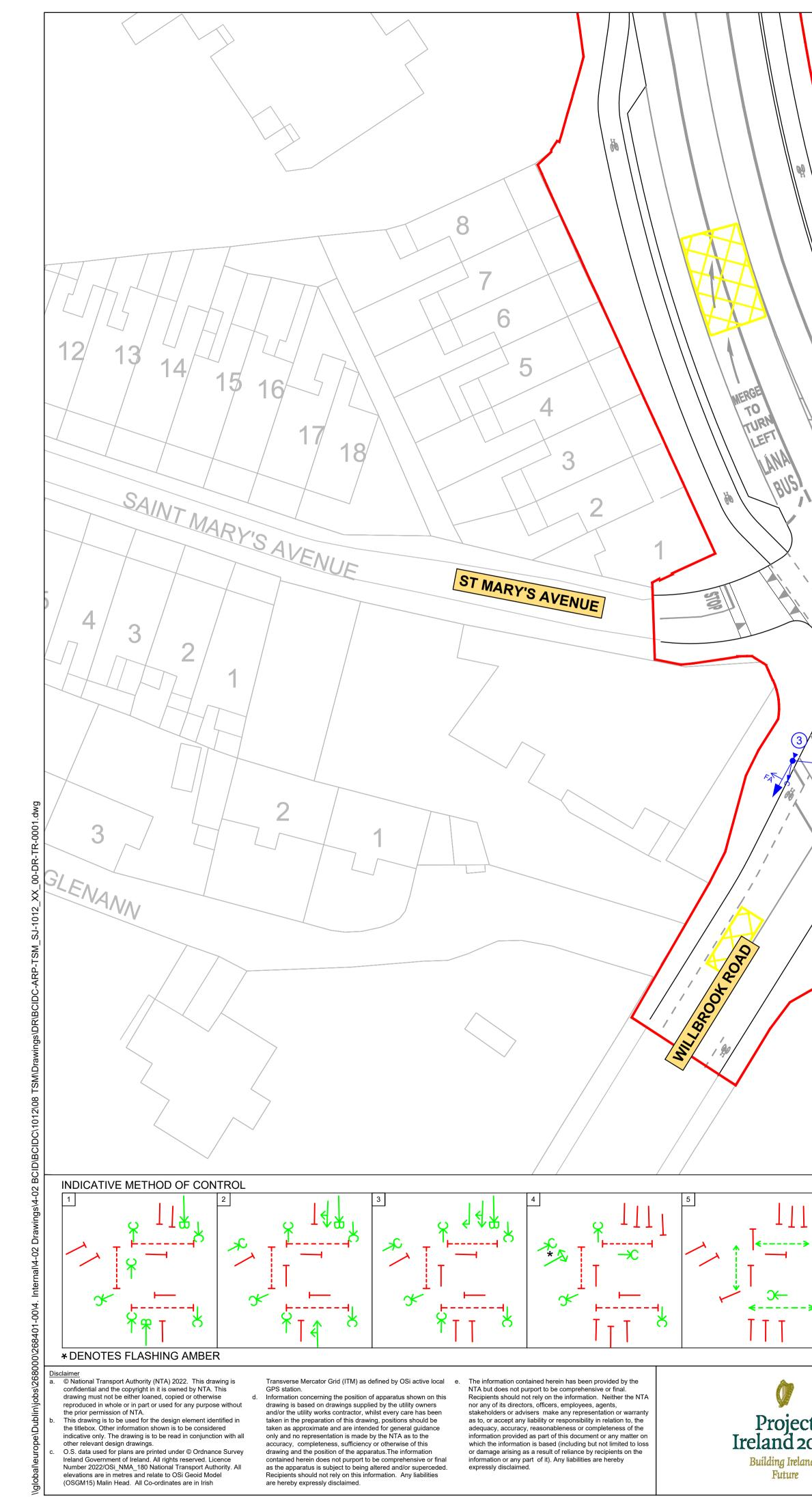
Future



DO NOT SCALE USE FIGURED DIMENSIONS ONLY

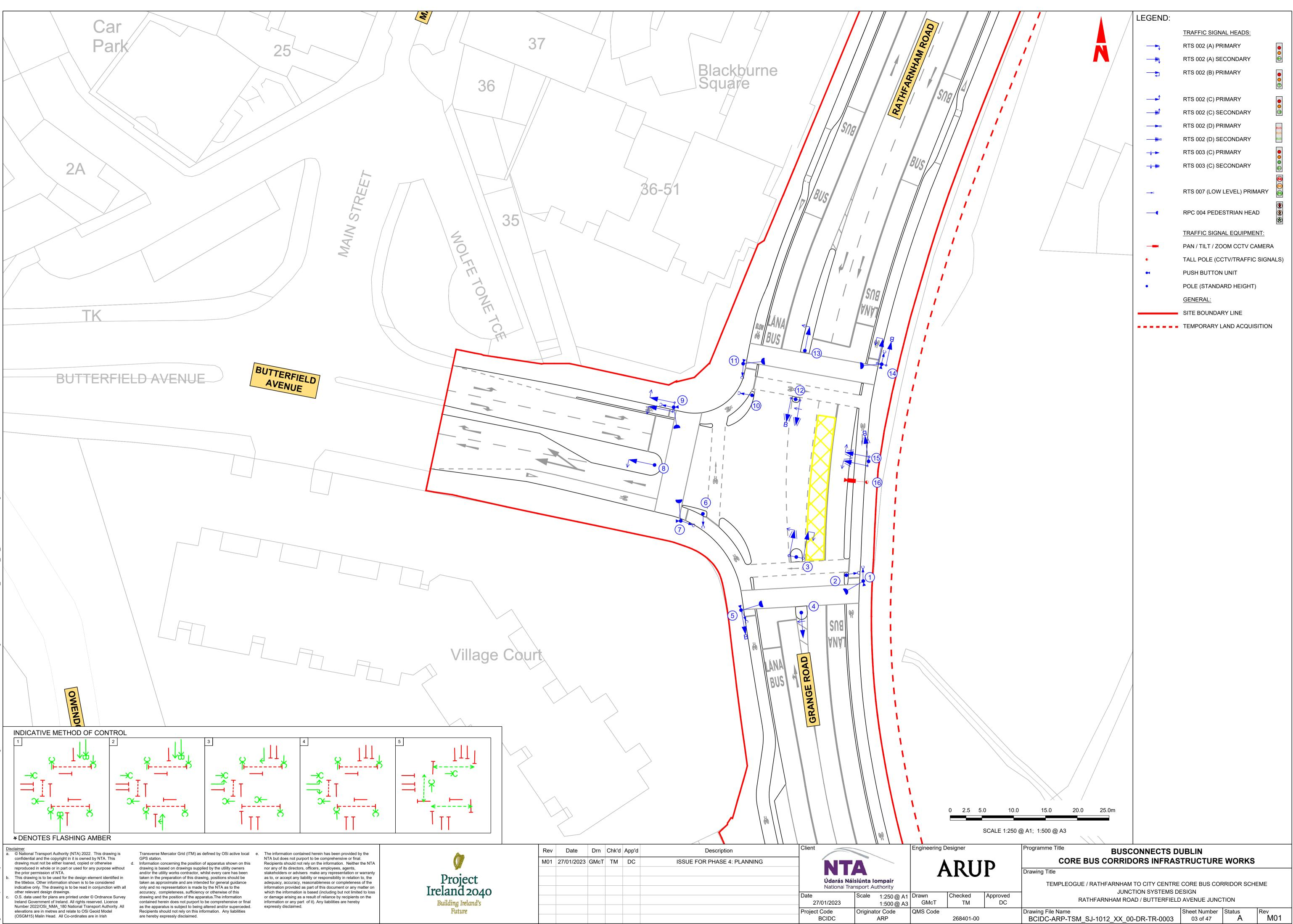




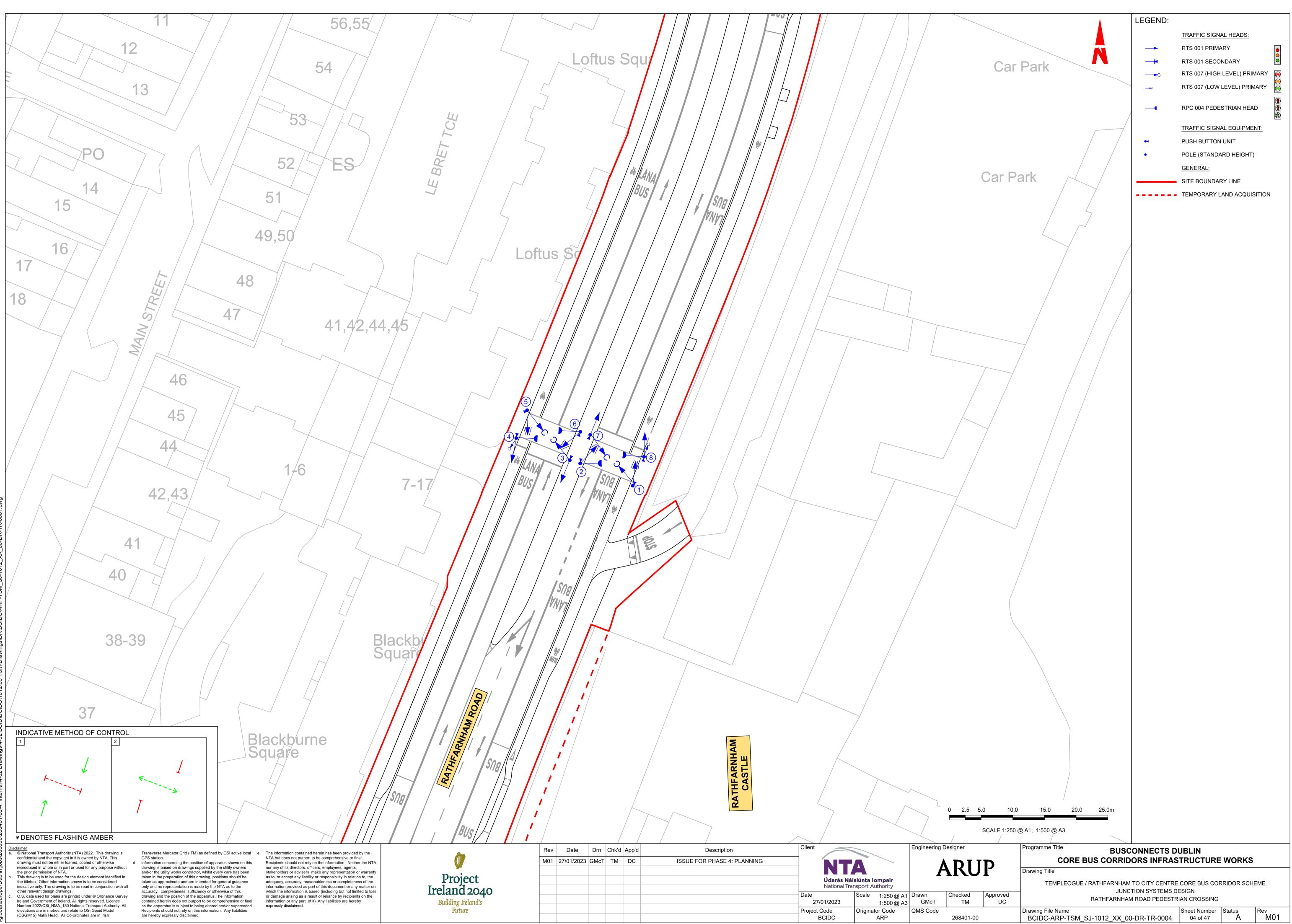


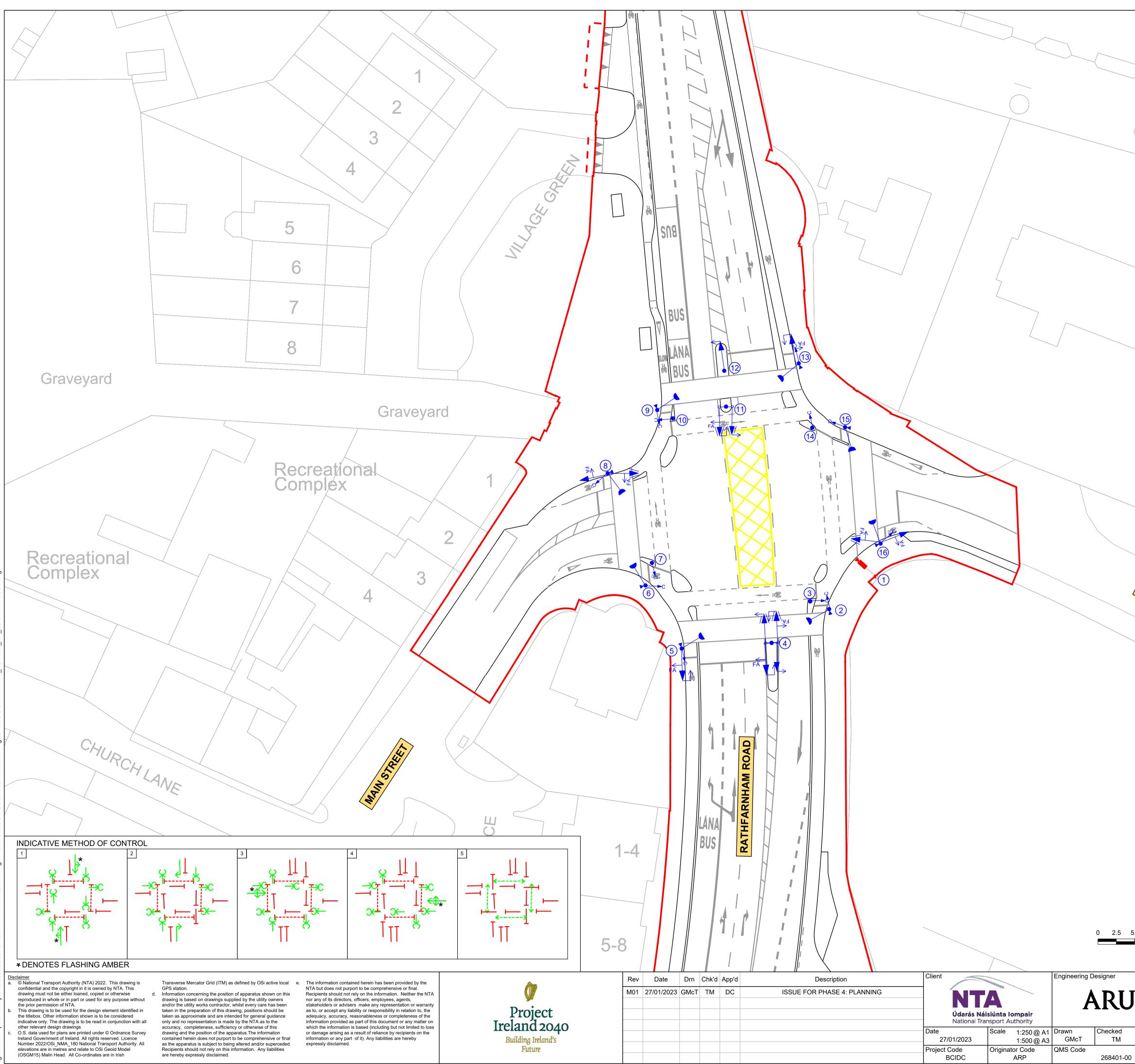
				k	LEGEND:	
						TRAFFIC SIGNAL HEADS:
					—— ▶∞	RTS 002 (D) PRIMARY
				N		RTS 002 (D) PRIMARY BUS BUS BUS BUS
						RTS 003 (A) PRIMARY
						RTS 003 (A) SECONDARY
					→ →	RTS 003 (C) PRIMARY
					→	RTS 003 (C) SECONDARY
						RTS 004 PRIMARY
						RTS 004 SECONDARY
					₩ _i č	
					 c	RTS 007 (LOW LEVEL) PRIMARY
					-•	RPC 004 PEDESTRIAN HEAD
						TRAFFIC SIGNAL EQUIPMENT:
						PAN / TILT / ZOOM CCTV CAMERA
					Ð	TALL POLE (CCTV/TRAFFIC SIGNALS)
					••	PUSH BUTTON UNIT
					•	POLE (STANDARD HEIGHT)
						GENERAL:
						SITE BOUNDARY LINE
SID						TEMPORARY LAND ACQUISITION
5 - 9						
				$\overline{\}$	-	
SUB SUB						
	` \					
	$\sum \sum$					
		N				
	and the second					
		\ ` .				
-		/ / /	×			
	OPP		\mathbf{x}			
	a NCA					
	GRANGE RO		\sim \sim \sim			
		8) SUB				
≥	/// ///	Ň N	0 2.5 5.0 10.0	15.0 20.0 25.0m		
	/ ////	1/ /		⊉ A1; 1:500 @ A3		
Rev Date Drn Chk'd App'd Description	Client		Engineering Designer	Programme Title BUSC	ONNECTS D	UBLIN
M01 27/01/2023 GMcT TM DC ISSUE FOR PHASE 4: PLANNING	NT			CORE BUS CORRIE		STRUCTURE WORKS
+			ARUP	Drawing Title		
040		isiúnta lompair ansport Authority			I TO CITY CENTRE TION SYSTEMS D	E CORE BUS CORRIDOR SCHEME DESIGN
ud's	Date 27/01/2023	Scale 1:250 @ A1 1:500 @ A3	Drawn Checked Approved GMcT TM DC		D / WILBROOK RO	
	Project Code BCIDC			Drawing File Name BCIDC-ARP-TSM_SJ-1012_XX_0)-DR-TR-0002	Sheet NumberStatusRev02 of 47AM01





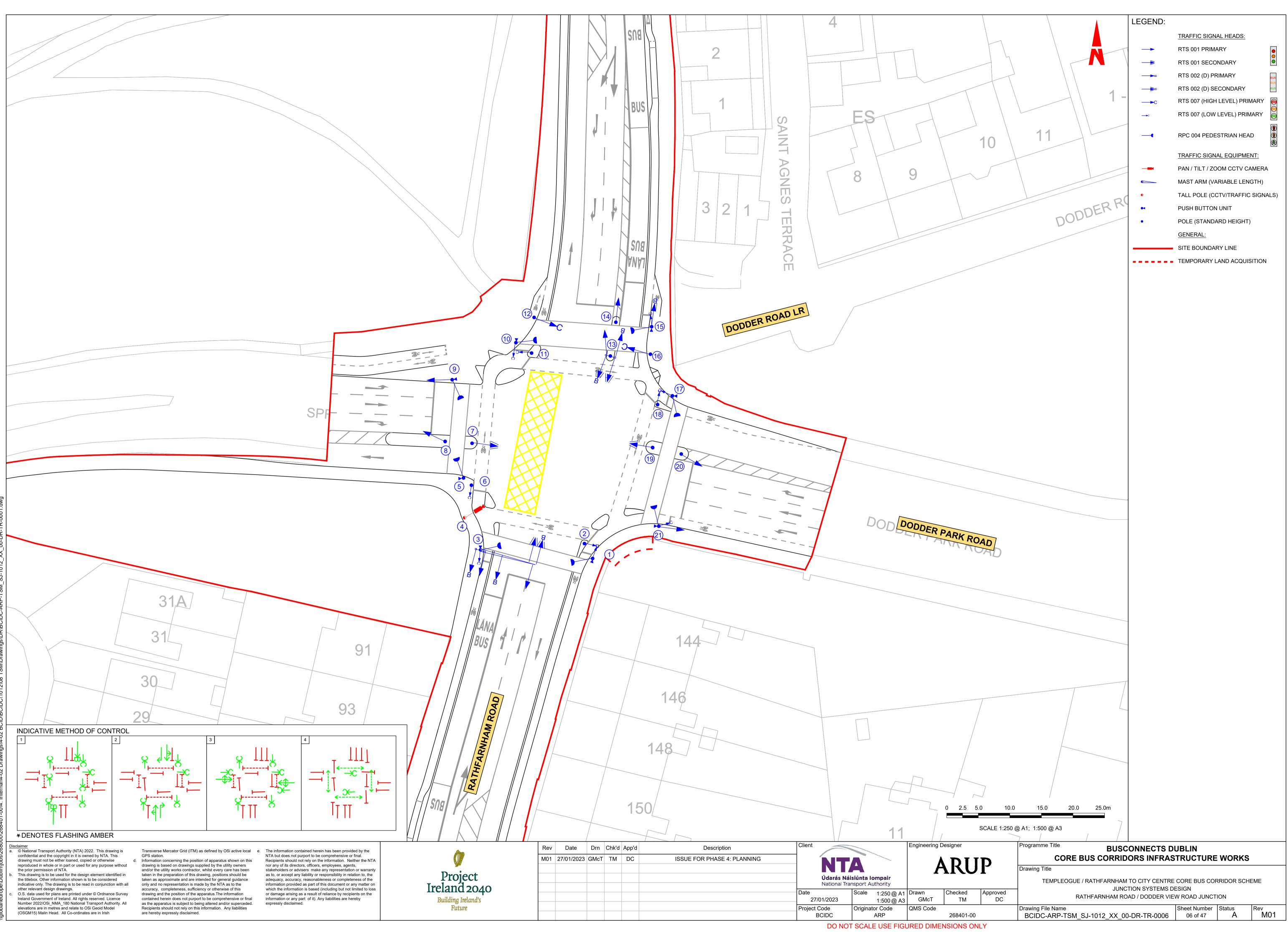
DO NOT SCALE USE FIGURED DIMENSIONS ONLY

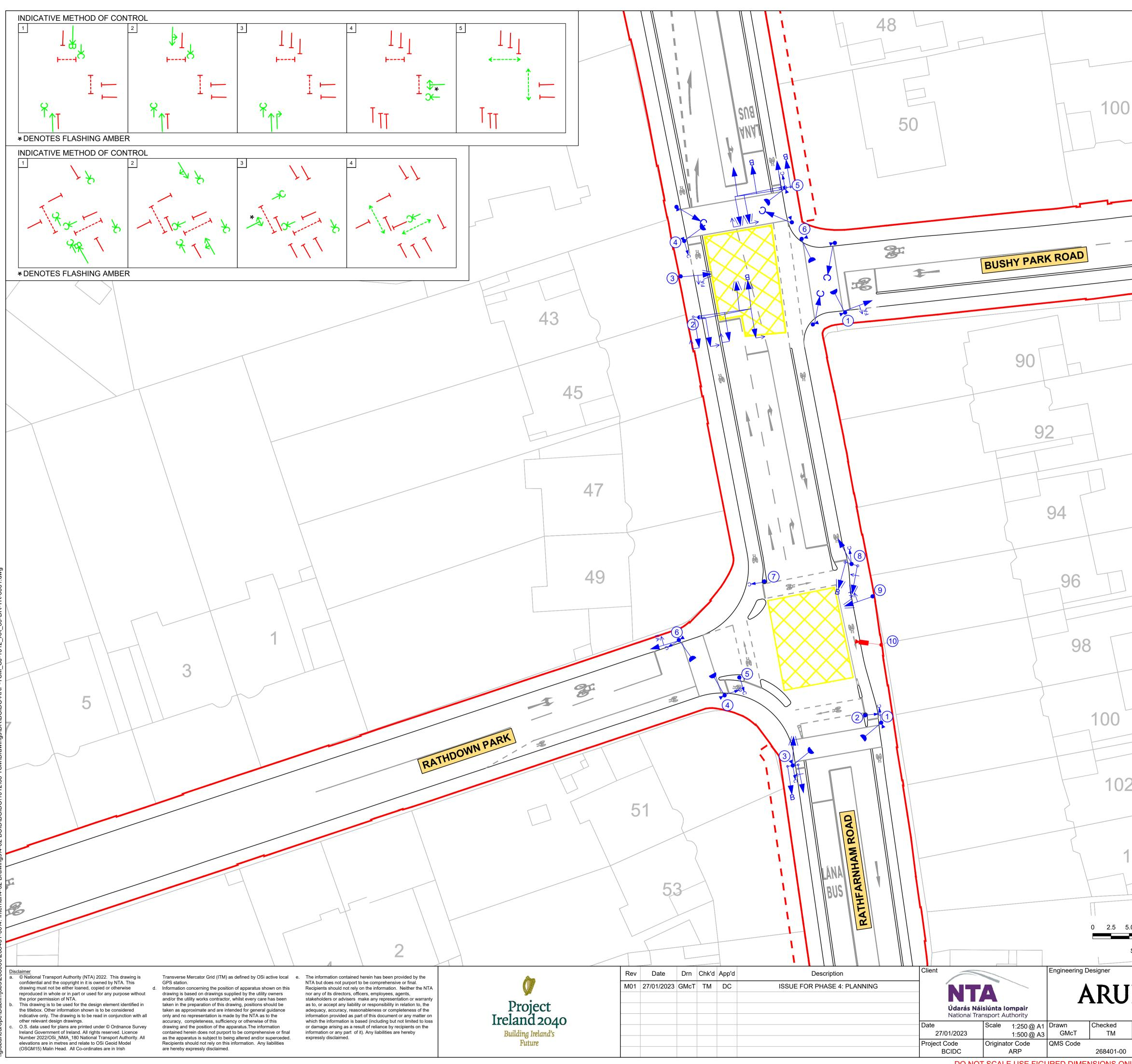




, , , , , , , , , , , , , , , , , , , ,	1 1 1				
CASTLESI		38 39	LEGEND:	TRAFFIC SIGNAL HEADS: RTS 002 (C) PRIMARY RTS 004 (C) SECONDARY RTS 004 PRIMARY RTS 004 SECONDARY RTS 007 (LOW LEVEL) PRIMARY RPC 004 PEDESTRIAN HEAD TRAFFIC SIGNAL EQUIPMENT: PAN / TILT / ZOOM CCTV CAMERA TALL POLE (CCTV/TRAFFIC SIGNA PUSH BUTTON UNIT POLE (STANDARD HEIGHT) GENERAL: SITE BOUNDARY LINE TEMPORARY LAND ACQUISITION	
Approved DC	A1; 1:500 @ A3 rogramme Title CORE BUS C rawing Title TEMPLEOGUE / RATHI	FARNHAM T	O CITY CENTRE	CORE BUS CORRIDOR SCHEME	

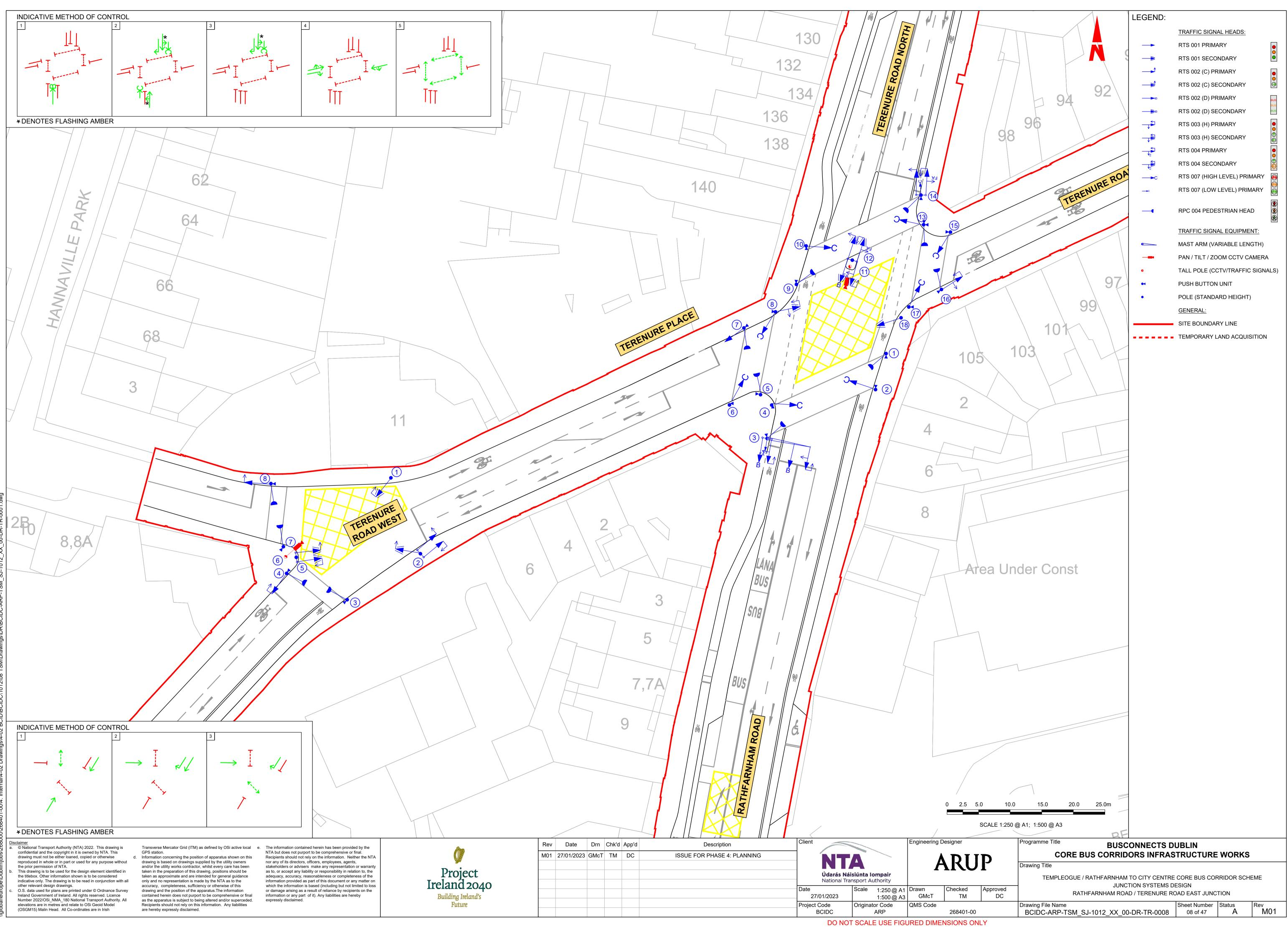
DO NOT SCALE USE FIGURED DIMENSIONS ONLY



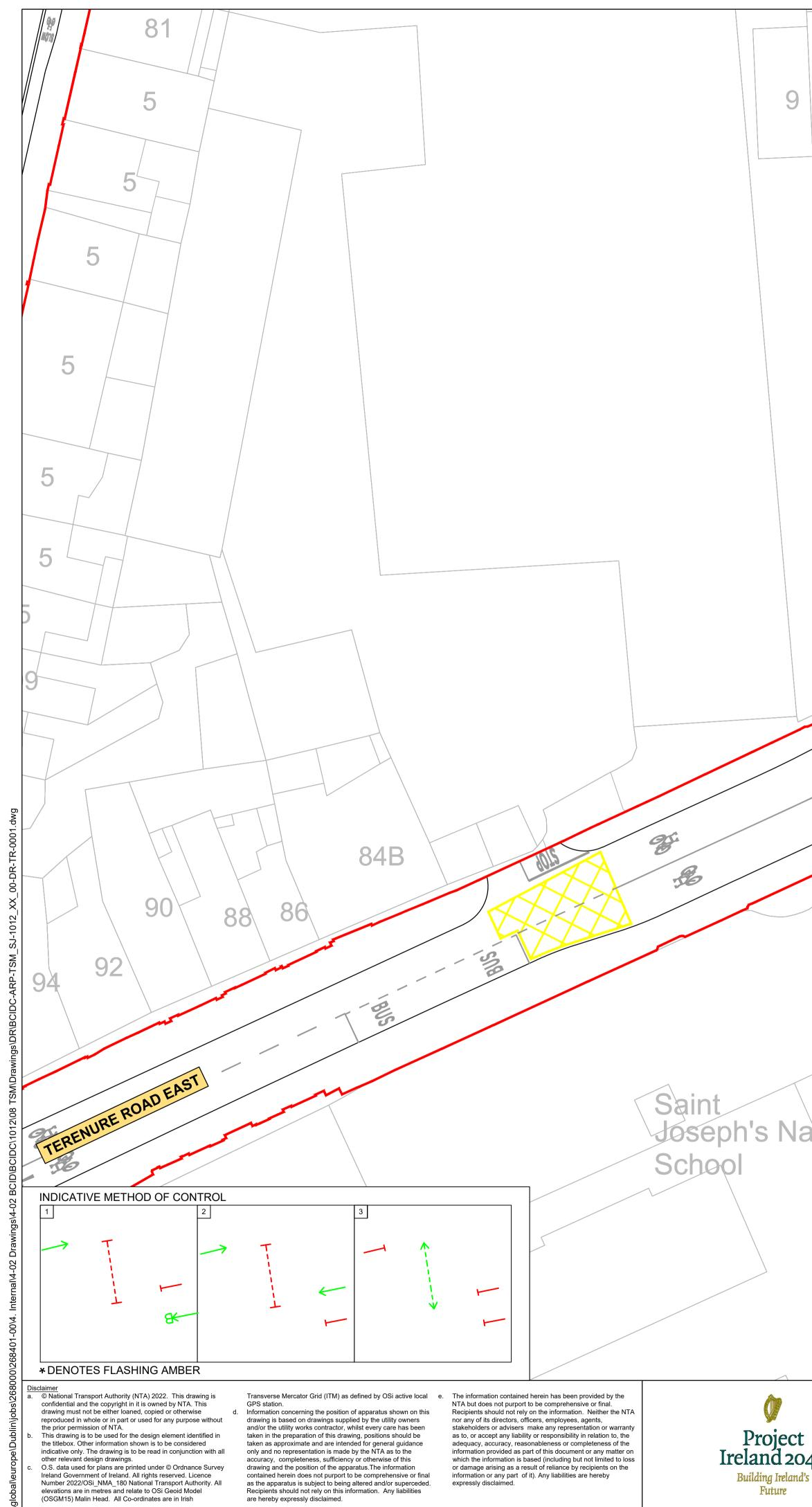


		LEGEND:			
			TRAFFIC SIGNA		
			RTS 001 PRIMA		
			RTS 001 SECO		
	96		RTS 002 (B) PR RTS 002 (B) SE		
98		⊊ 	RTS 002 (C) PR		
			RTS 002 (C) SE		
		—	RTS 002 (D) PR	IMARY	BUS
		— ▶∞	RTS 002 (D) SE	CONDARY	BUS BUS
		- + ►	RTS 003 (C) PR	IMARY	•
		→	RTS 003 (C) SE	CONDARY	•
	21	v _⊄	RTS 004 PRIMA		
			RTS 004 SECO		
		C	RTS 007 (HIGH RTS 007 (LOW I		60
	18				
			RPC 004 PEDES	STRIAN HEAD	() () () ()
			TRAFFIC SIGNA	AL EQUIPMENT	
			PAN / TILT / ZO	OM CCTV CAM	IERA
		Ð	TALL POLE (CC	TV/TRAFFIC S	IGNALS)
		0	MAST ARM (VA	RIABLE LENGT	ſH)
		••	PUSH BUTTON		
		•	POLE (STANDA	RD HEIGHT)	
			<u>GENERAL:</u> SITE BOUNDAR		
			TEMPORARY L		ION
1					
2					
04					
.0 10.0 15.0 20	0.0 25.0m				
SCALE 1:250 @ A1; 1:500 @ A3					
Programme Title		ONNECTS DU			
Drawing Title	E BUS CORRID	UKS INFRAS	INUCIURE	WURKS	
	UE / RATHFARNHAM			RIDOR SCHEN	ΛE
Approved DC RATHFARNHAM ROA	JUNC ⁻ AD / RATHDOWN PAR	TION SYSTEMS DE K & RATHFARNHA		Y PARK ROAD	JUNCTION
Drawing File Name BCIDC-ARP-TSI	M_SJ-1012_XX_00		Sheet Number 07 of 47	Status F	Rev M01

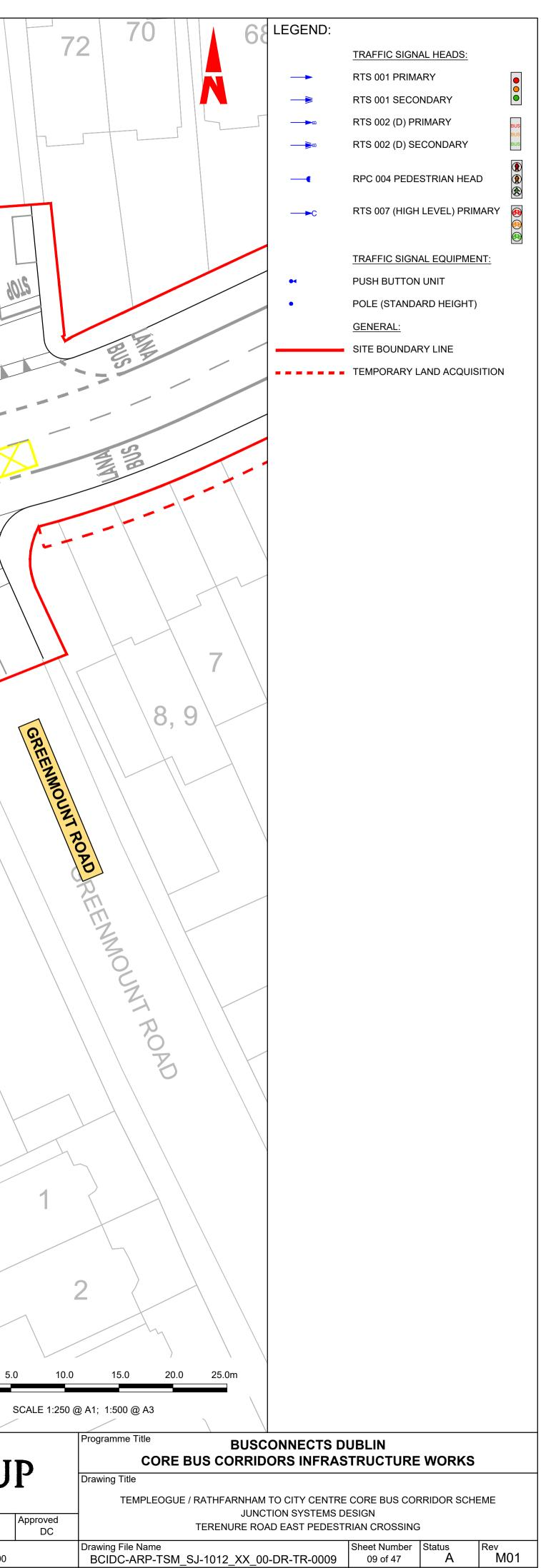
DO NOT SCALE USE FIGURED DIMENSIONS ONLY

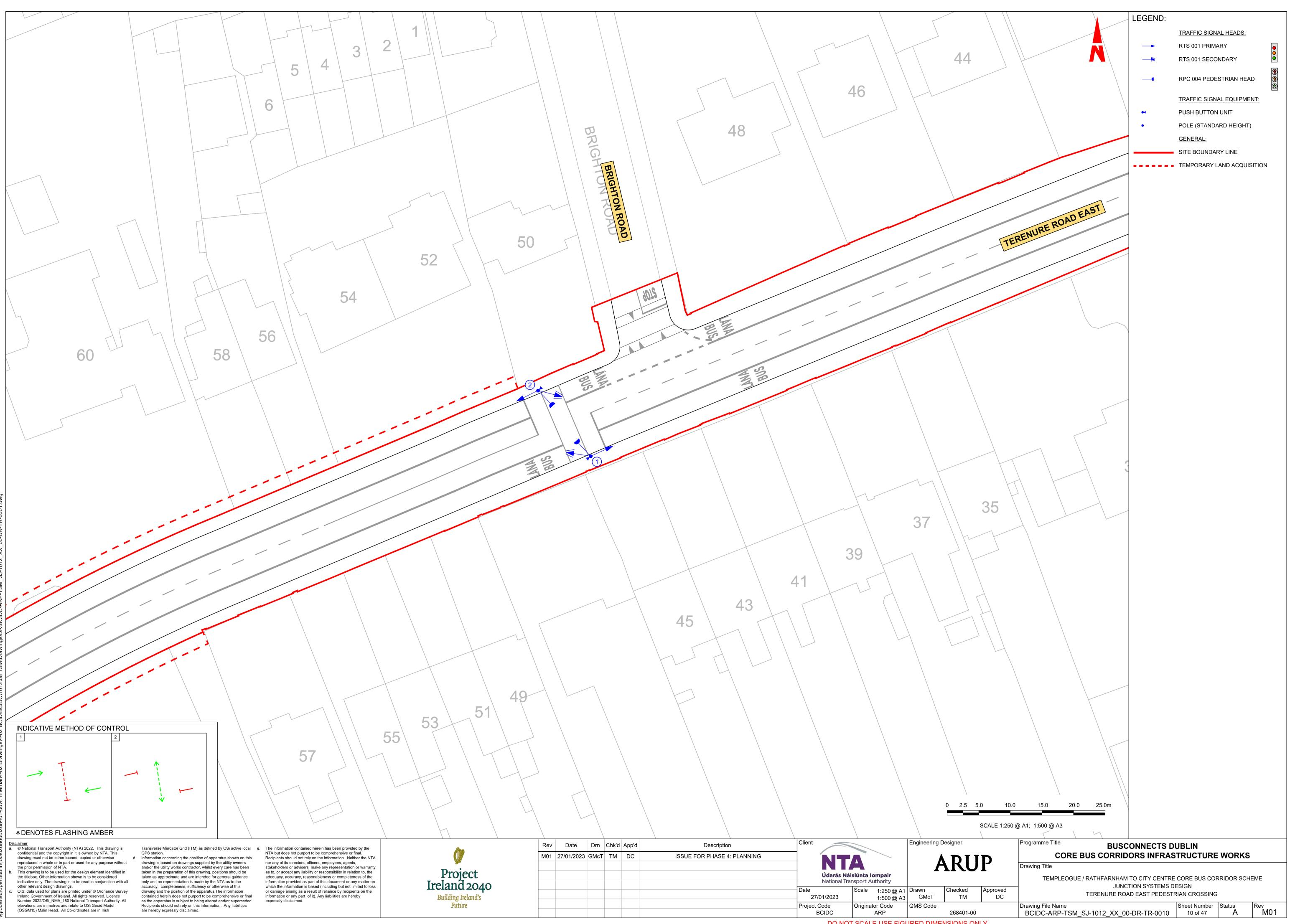


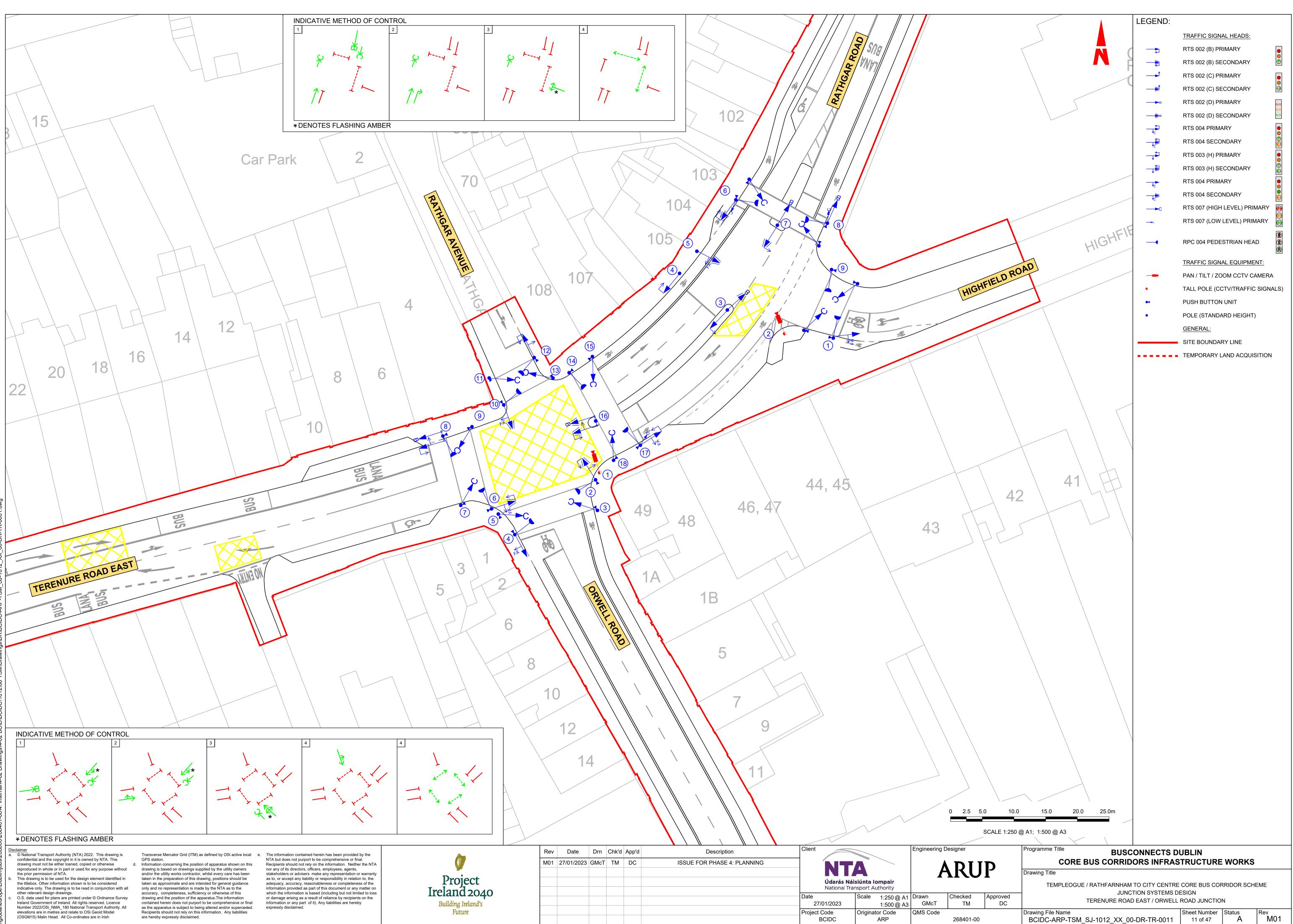
		Duto	5	onin a	, .pp u	Beeenplien				
	M01	27/01/2023	GMcT	ТМ	DC	ISSUE FOR PHASE 4: PLANNING			Α	DII
									l P	KU
								siúnta Iompair nsport Authority	_	
40								-	_	
								Scale 1:250 @ A1	Drawn	Checked
5							27/01/2023	1:500@A3	GMcT	ТМ
							Project Code	Originator Code	QMS Code	
							BCIDC	ARP		268401-00

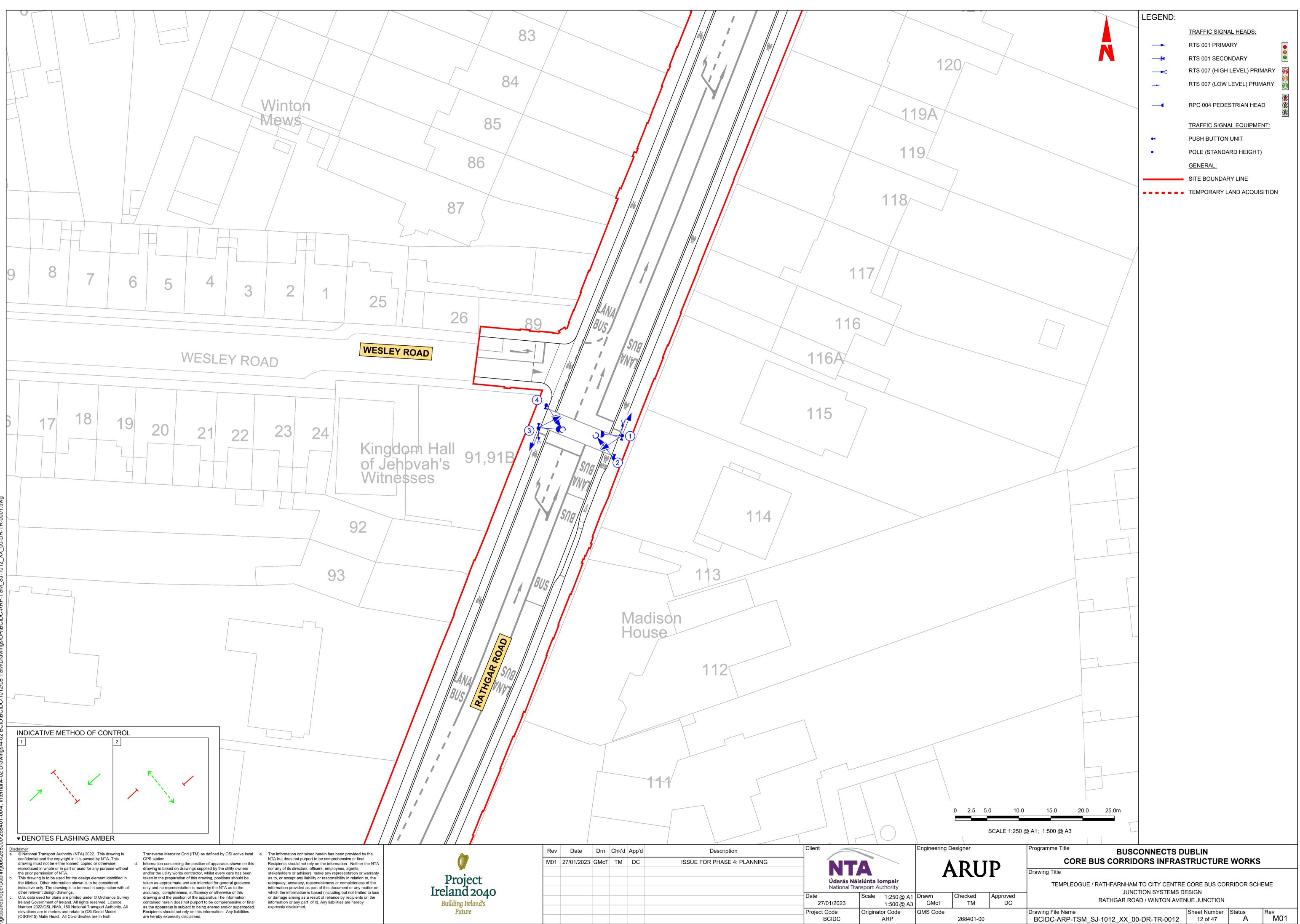


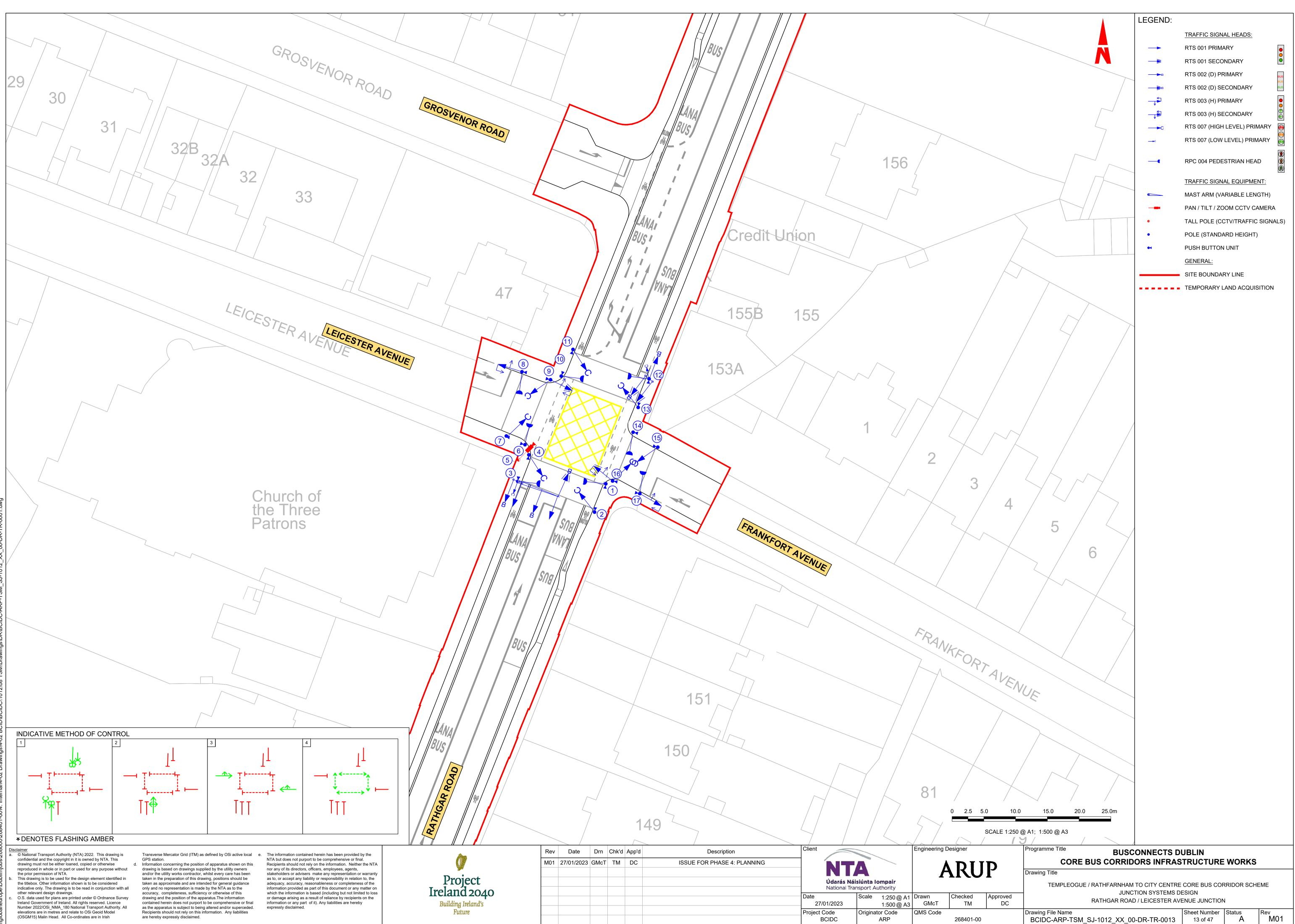
10 1		78	76/	76	74	744		HEATHFIELD ROAD
8	80						T.	S
			SIR	BUS		STR		
		BES						901
			SUB					
	2				A		77	
						79		
					81			
				83	8			
ational	aint los	opb's						
ational _S C	atholic	Church				H		
								0 2.5 5
	~							
	Rev Date D M01 27/01/2023 GI	vrn Chk'd App'd McT TM DC	Descript ISSUE FOR PHASE		Client		Engineering D	esigner
)40 I's					Údarás Nái National Tra	siúnta Iompair nsport Authority		Checked
ľs					27/01/2023 Project Code BCIDC	1:500 @ A3 Originator Code ARP		TM 268401-00

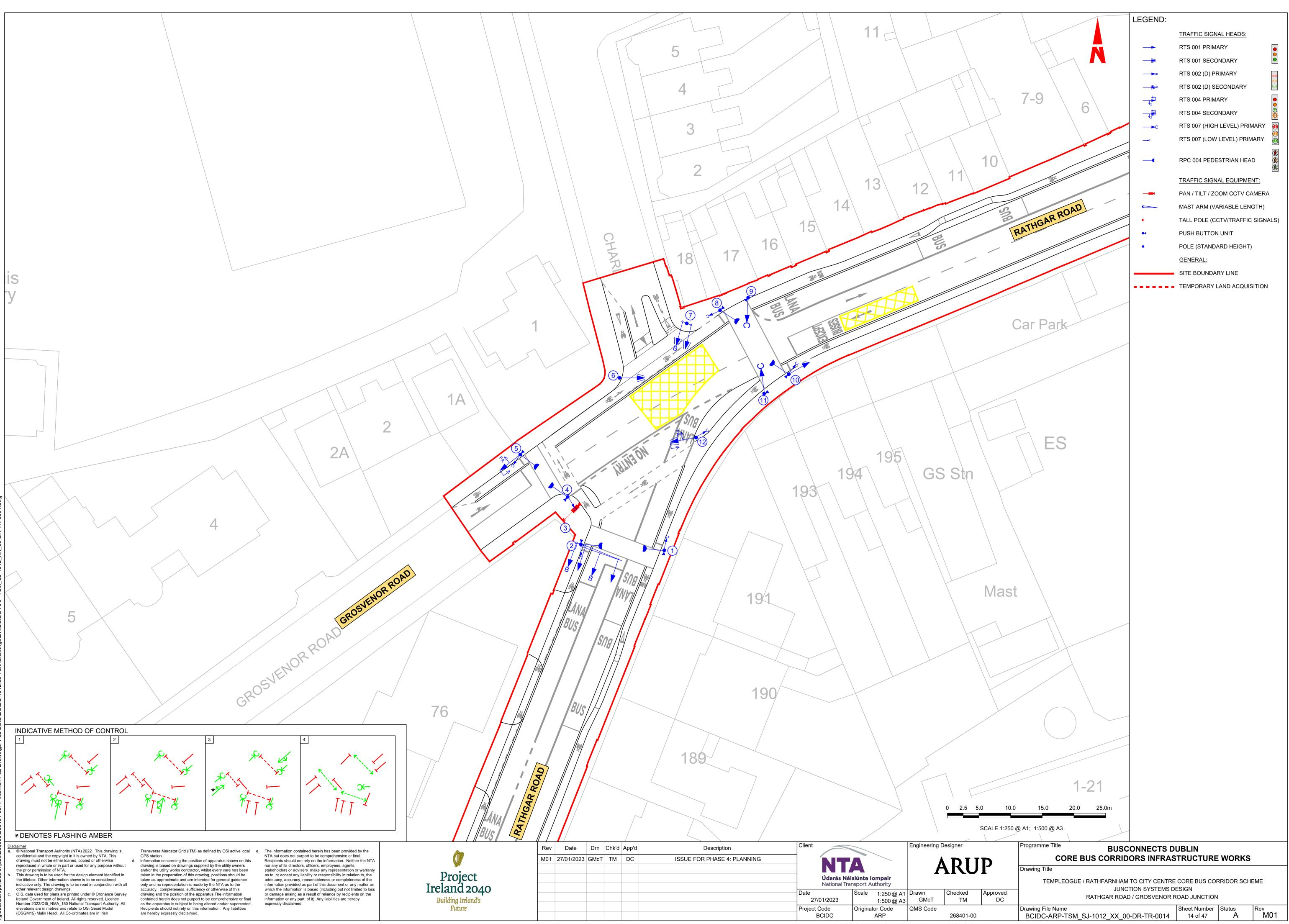






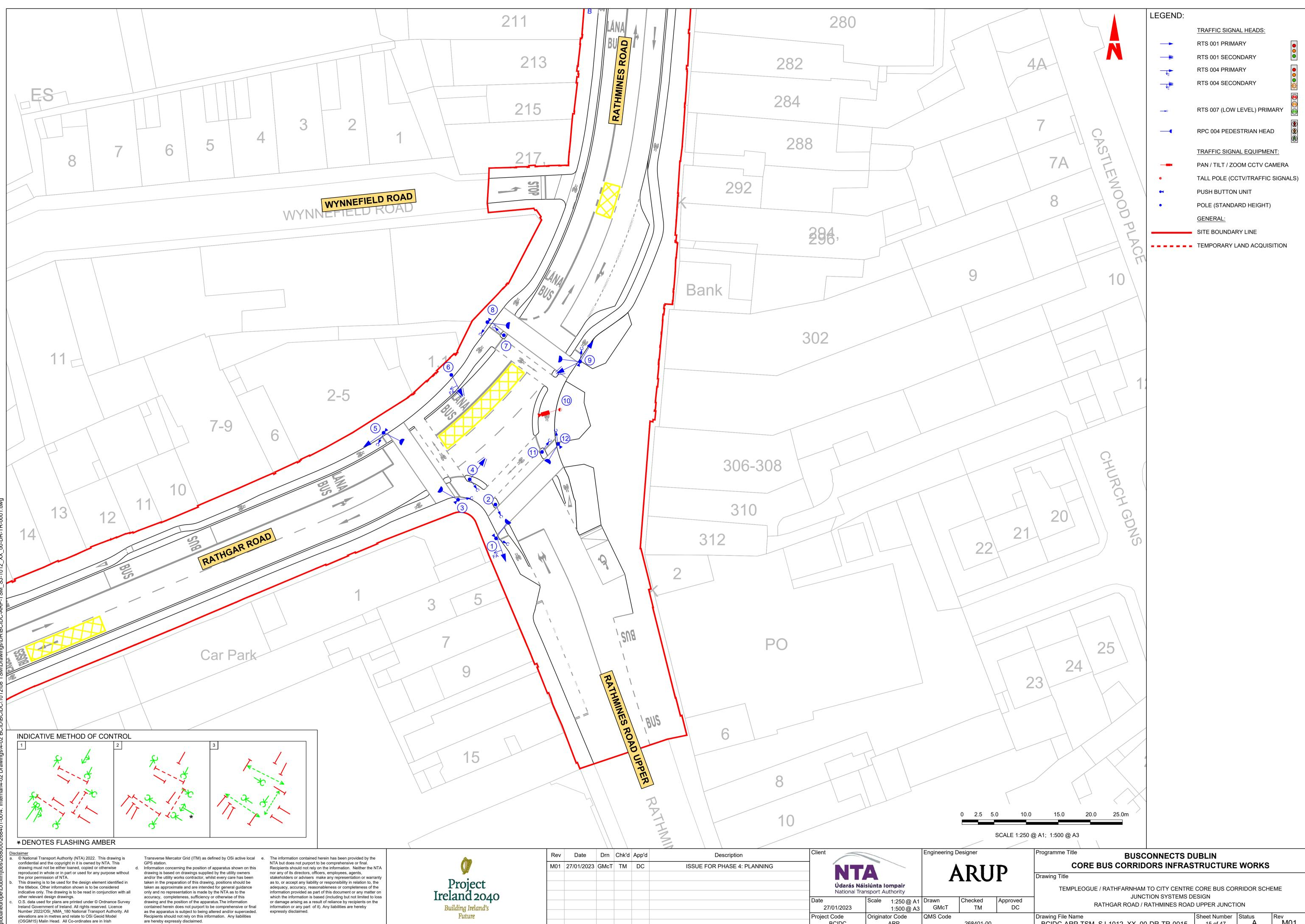






-	
-	
940	
ľs	

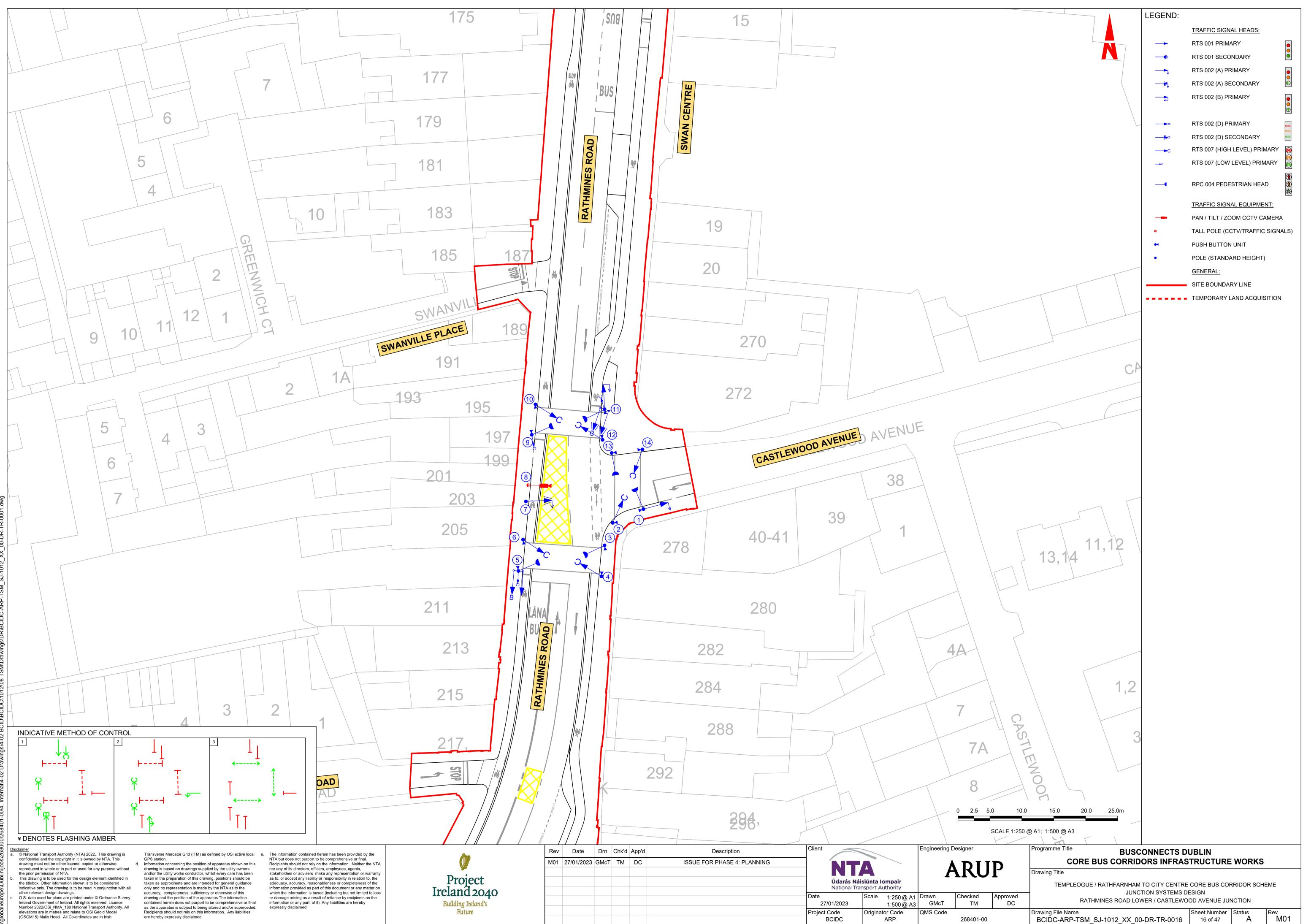
Date	Dm	Crik d	App a	Description				U U	
7/01/2023	GMcT	ТМ	DC	ISSUE FOR PHASE 4: PLANNING				DIT	T
						A	<i>F</i>	NKU	
						isiúnta Iompair Insport Authority			
					Date	Scale 1:250 @ A1	Drawn	Checked	F
					27/01/2023	1:500@A3	GMcT	ТМ	
					Project Code	Originator Code	QMS Code		
					BCIDC	ARP		268401-00	



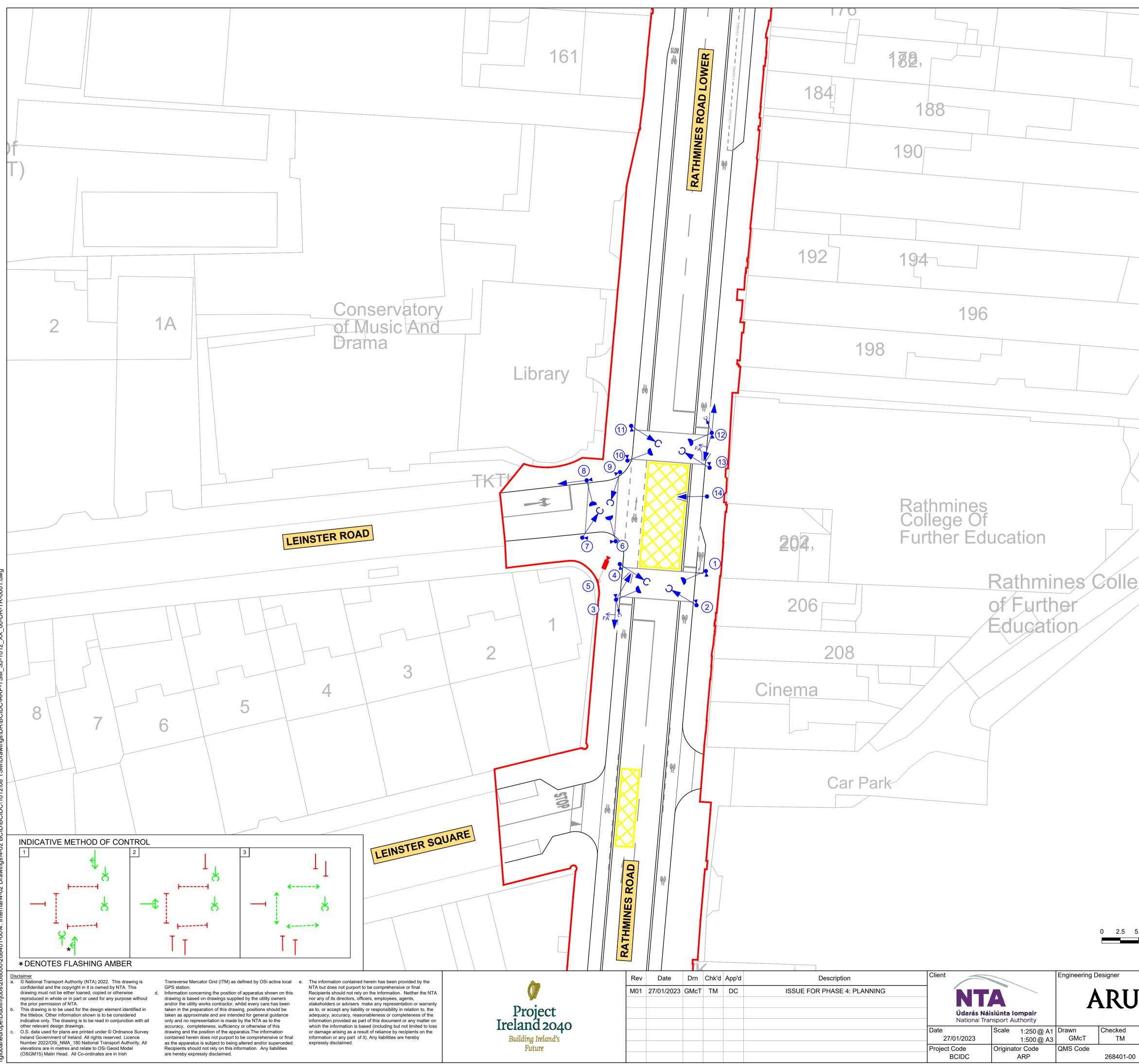
		Date	Scale 1.250 @ A1	Drawn	Checked	Appro
		Dale	Scale 1:250@A1	Diawii	Checked	Appro
		27/01/2023	1:500 @ A3	GMcT	TM	[
					/	
		Project Code	Originator Code	QMS Code		
		BCIDC	ARP		268401-00	
						V

BCIDC-ARP-TSM_SJ-1012_XX_00-DR-TR-0015 15 of 47

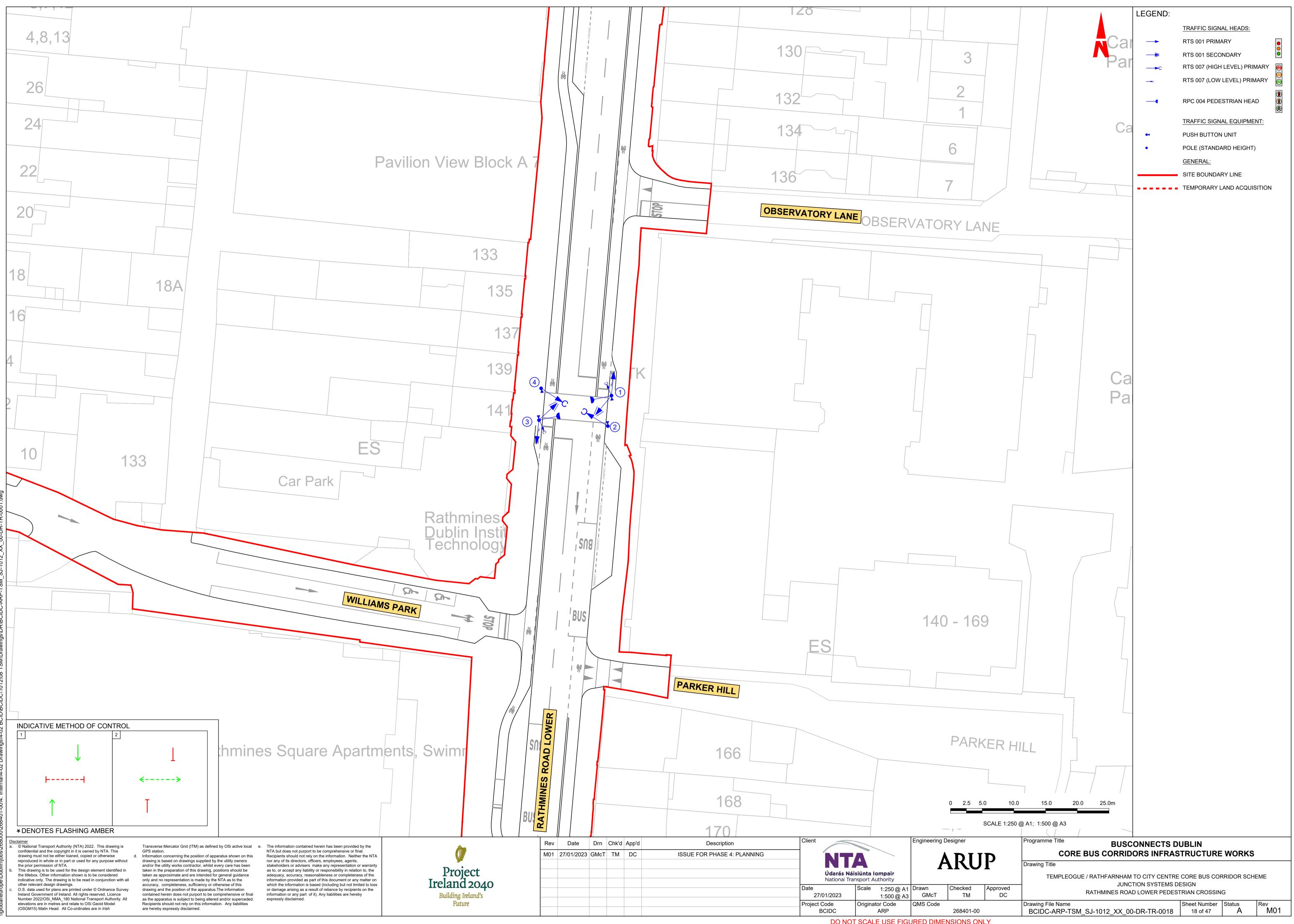
M01 Α



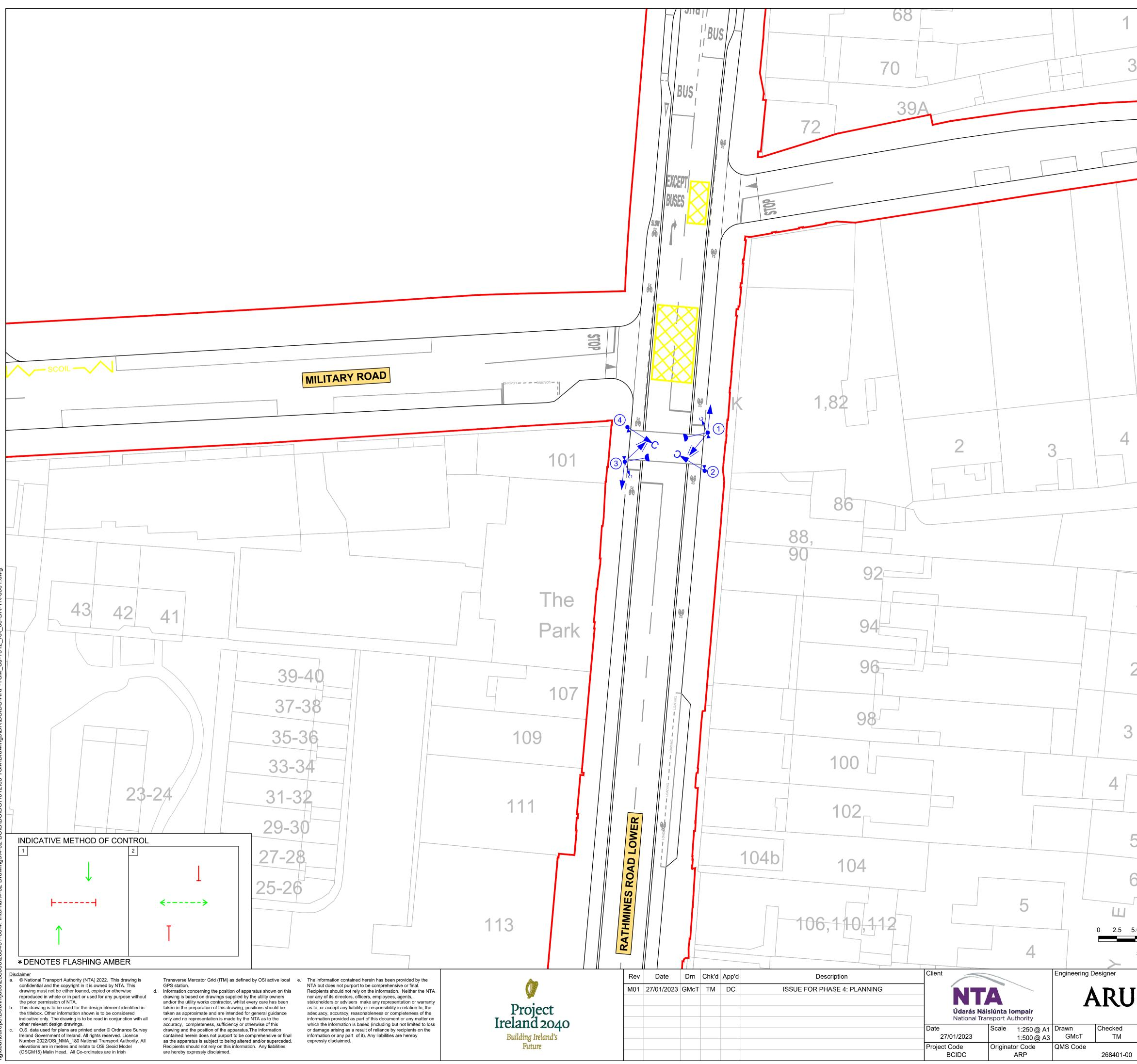
DO NOT SCALE USE FIGURED DIMENSIONS ONLY



	LEGEND:TRAFFIC SIGNAL HEADS:TRS 001 PRIMARYTS 001 SECONDARYTS 004 PRIMARYTS 004 PRIMARYTS 004 SECONDARYTS 007 (HIGH LEVEL) PRIMARYTS 007 (LOW LEVEL) PRIMARYTRS 007 (LOW LEVEL) PRIMARYTRAFFIC SIGNAL EQUIPMENT:PAN / TILT / ZOOM CCTV CAMERAPAN / TILT / ZOOM CCTV CAMERALSPUSH BUTTON UNITPOLE (STANDARD HEIGHT)GENERAL:SITE BOUNDARY LINETEMPORARY LAND ACQUISITION
CORE BUS CORRIDO Drawing Title TEMPLEOGUE / RATHFARNHAM JUNC	ONNECTS DUBLIN ORS INFRASTRUCTURE WORKS TO CITY CENTRE CORE BUS CORRIDOR SCHEME FION SYSTEMS DESIGN OWER / LEINSTER ROAD JUNCTION OWER / LEINSTER ROAD JUNCTION

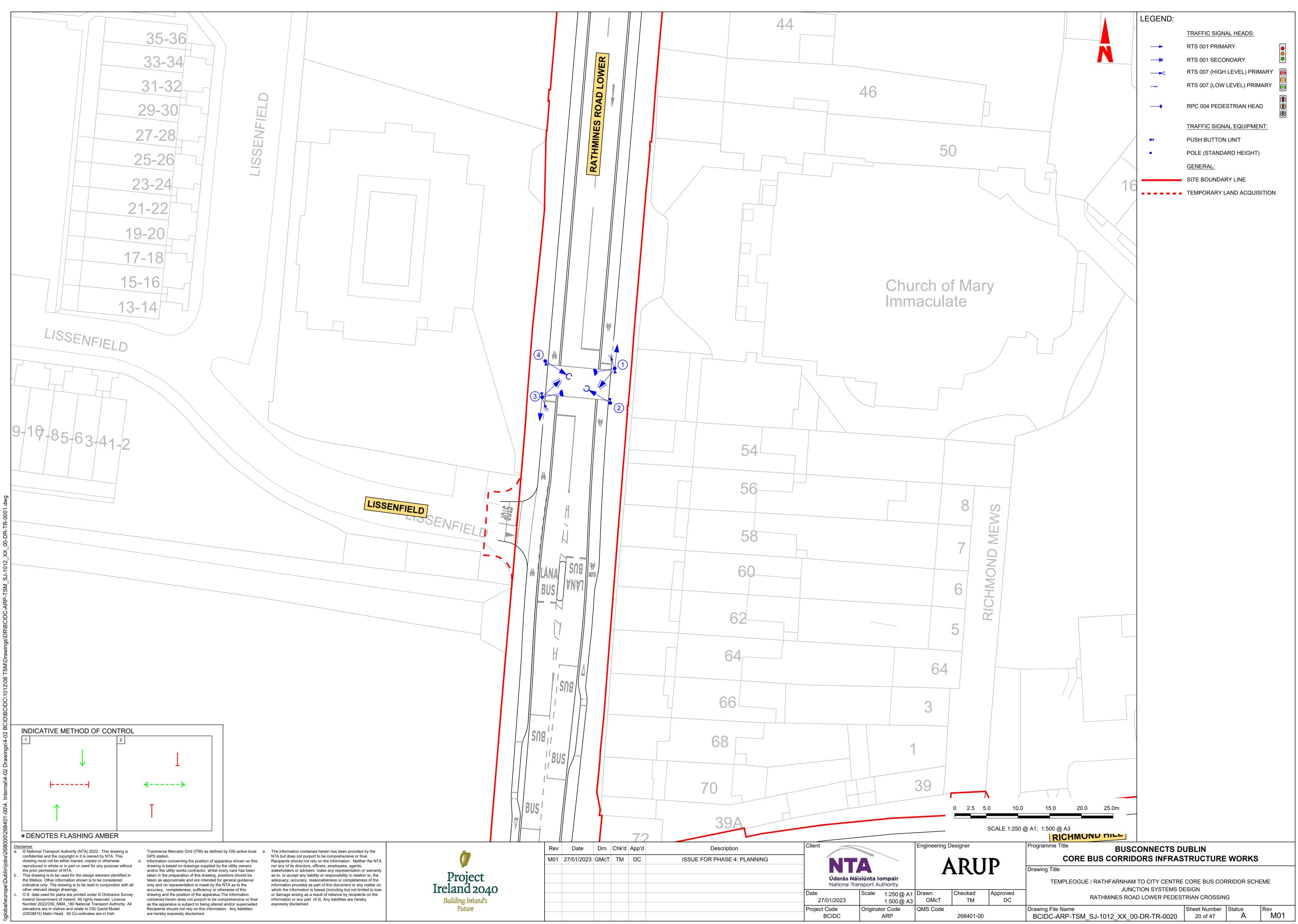


DO NOT SCALE USE FIGURED DIMENSIONS ONLY

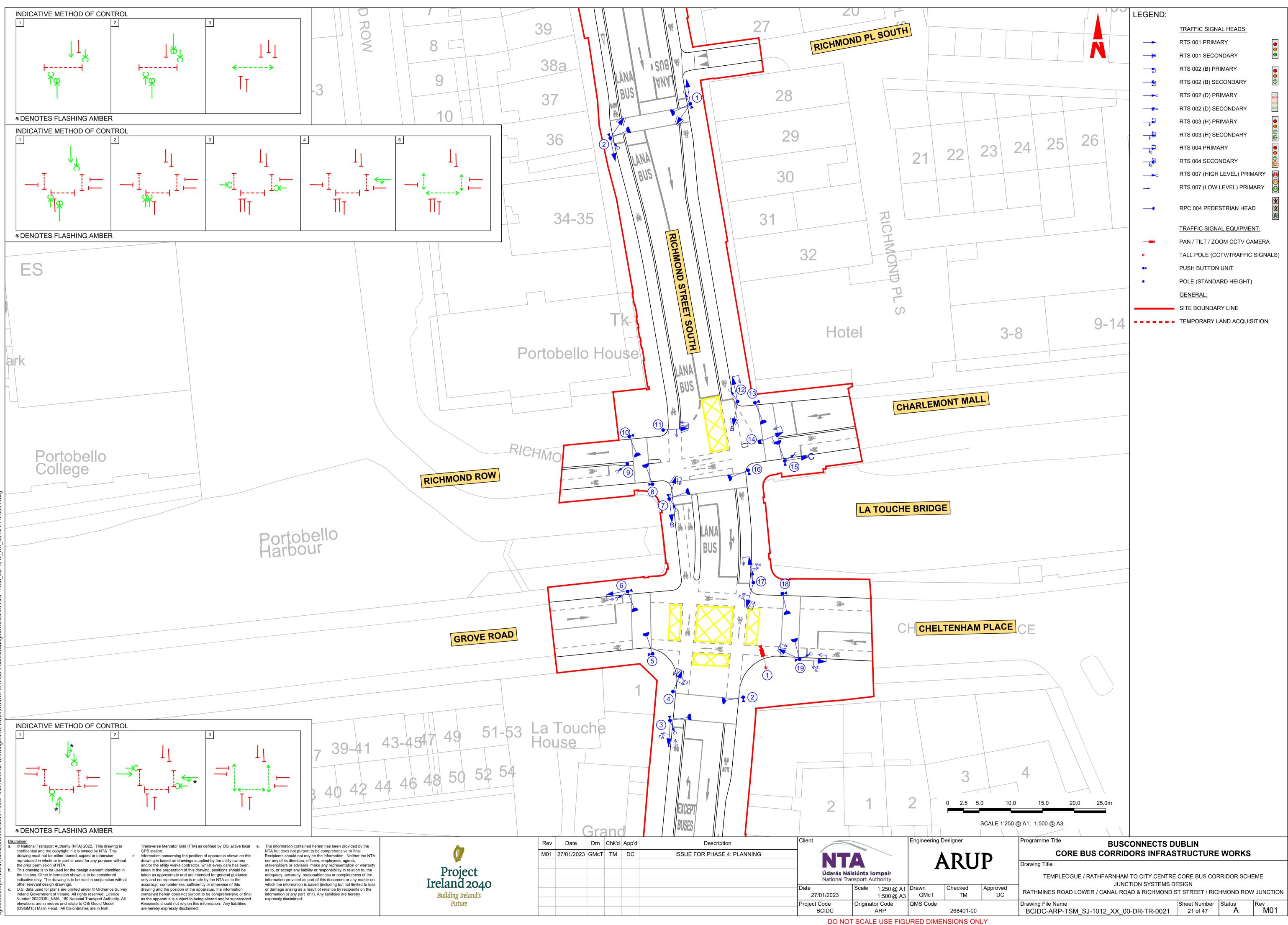


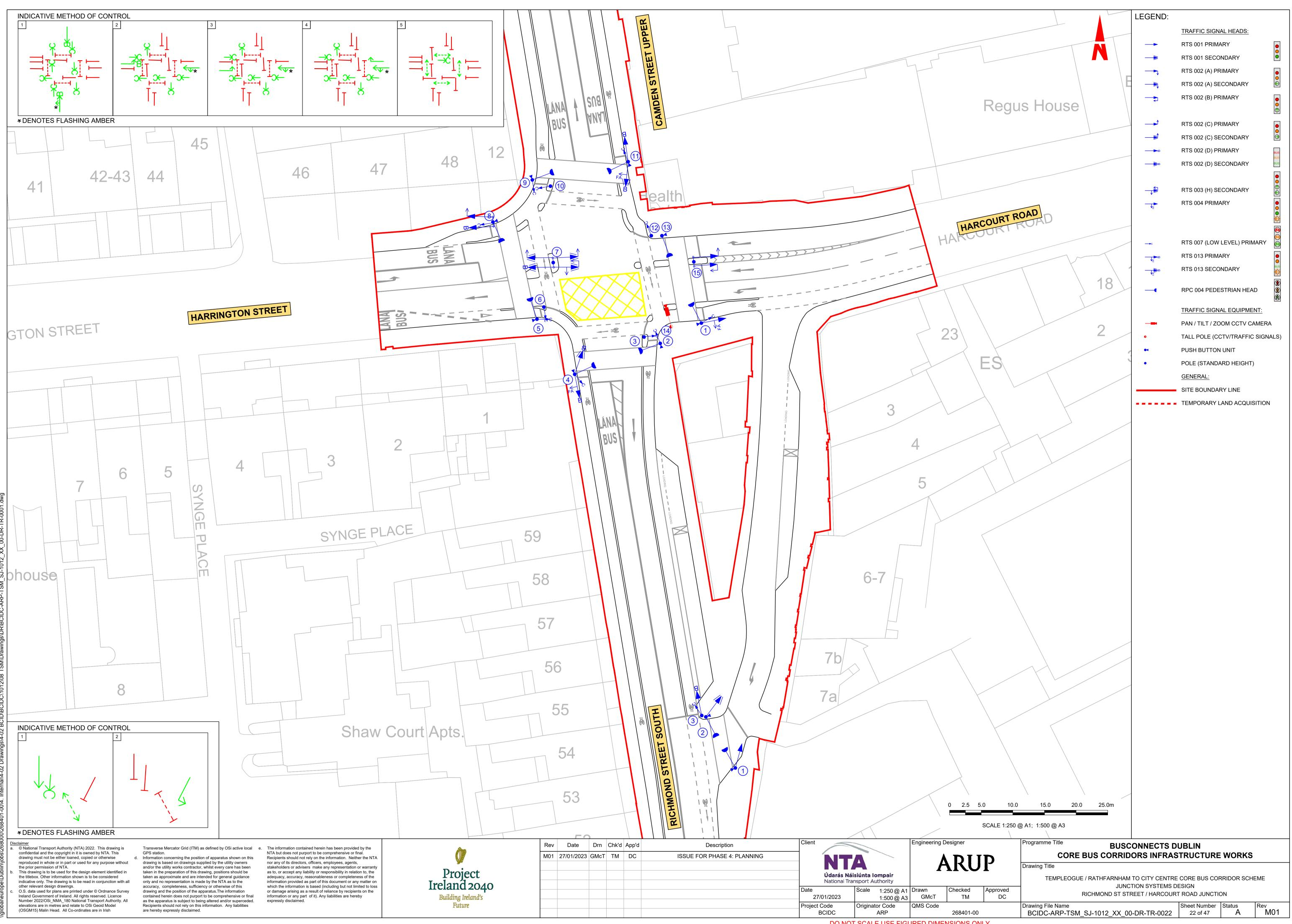
5 5 5 5 5 5 5 5 5 5 5 5 5 5 5 5 5 5 5			TRAFFIC SIGN RTS 001 PRIM RTS 007 (HIGH RTS 007 (LOW RPC 004 PEDE TRAFFIC SIGN PUSH BUTTON POLE (STAND) GENERAL: SITE BOUNDA TEMPORARY I	ARY NDARY I LEVEL) PRIMA ESTRIAN HEAD AL EQUIPMEN I UNIT ARD HEIGHT) RY LINE	ARY () () () () () () () () () () () () () (
SCALE 1:250 @	Programme Title BU:	SCONNECTS D		WODKO	
Approved			E CORE BUS COI	RRIDOR SCHE	ME
DC	Drawing File Name BCIDC-ARP-TSM SJ-1012 XX		Sheet Number 19 of 47		Rev M01

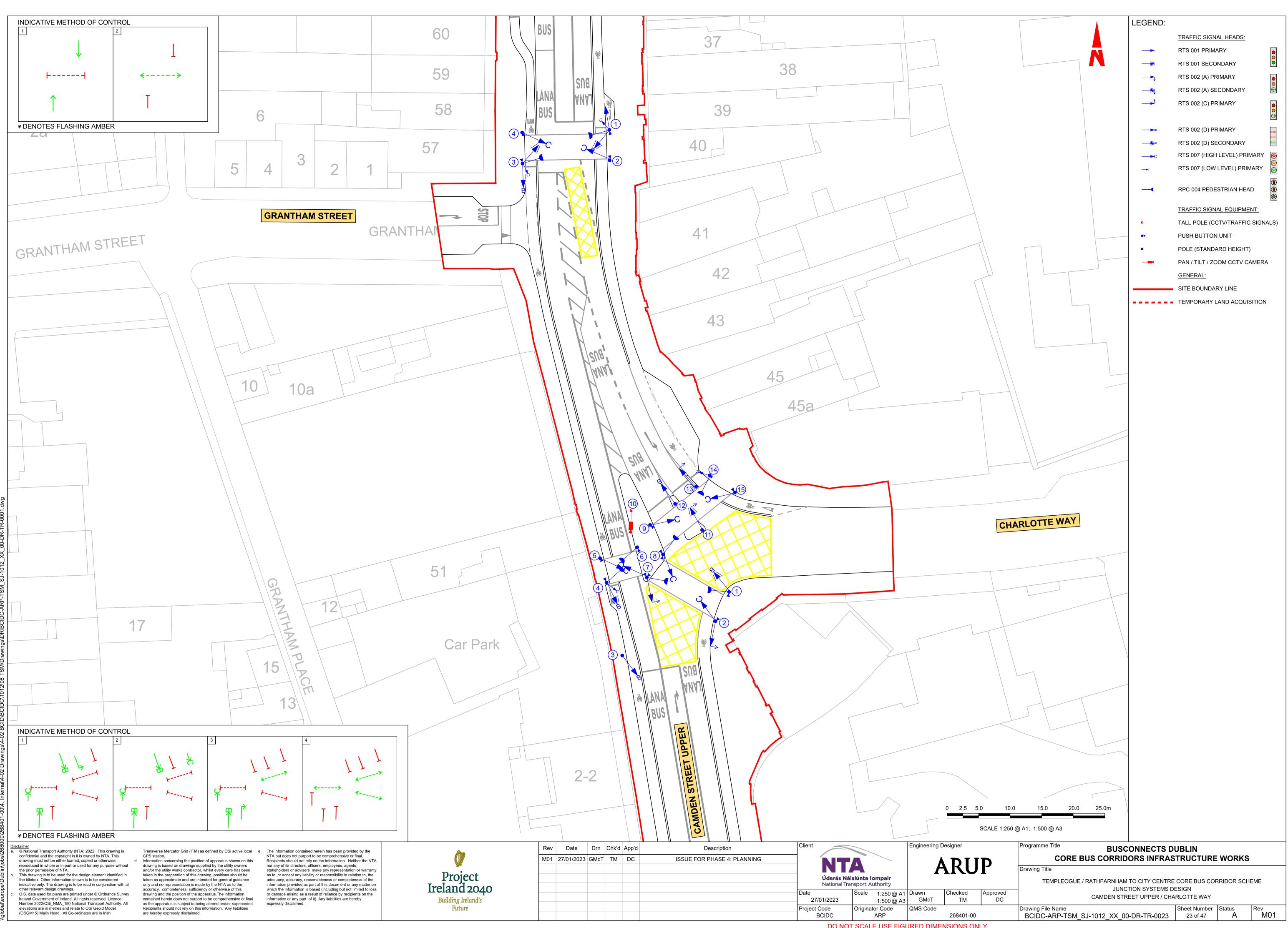
DO NOT SCALE USE FIGURED DIMENSIONS ONLY

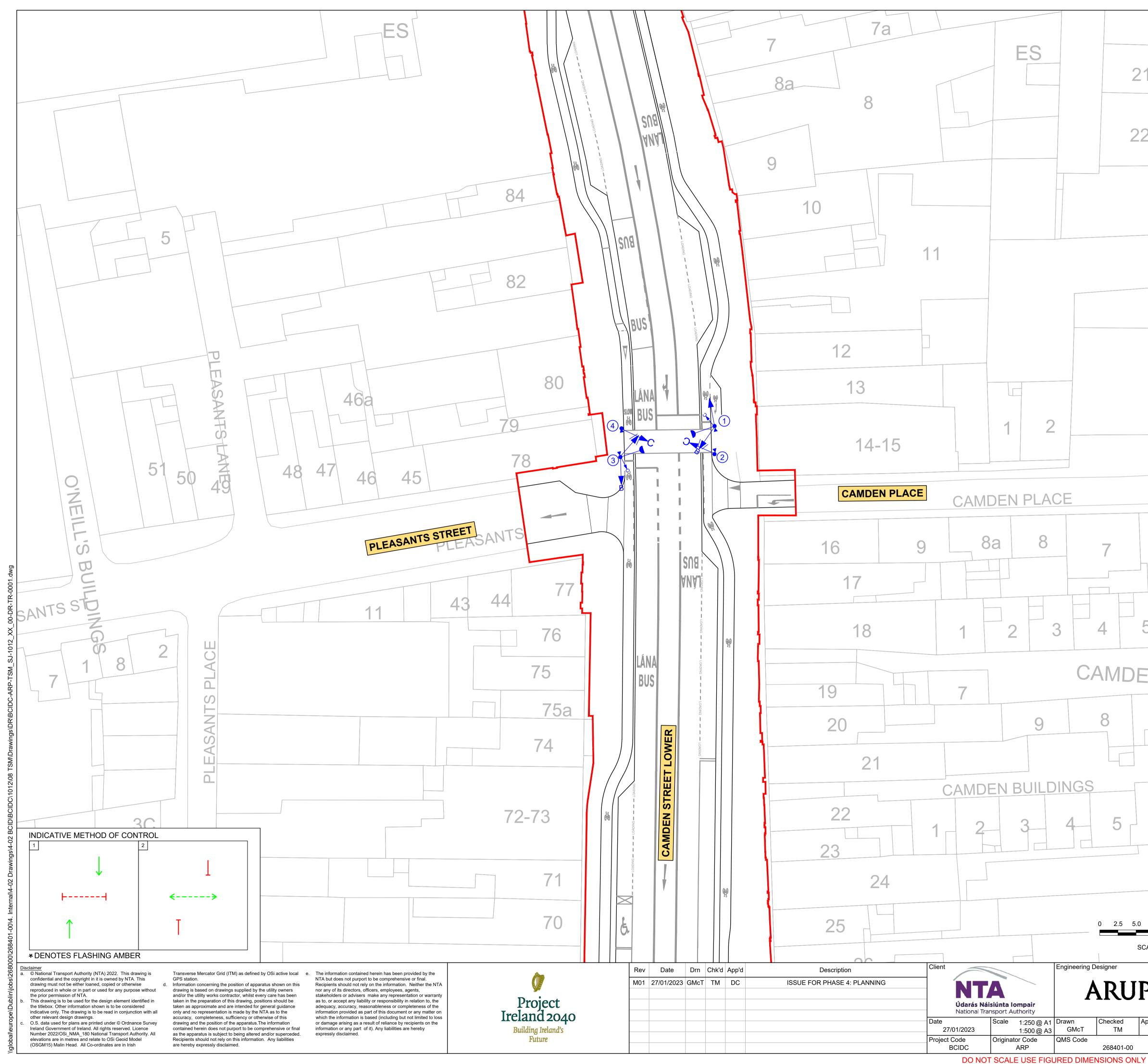


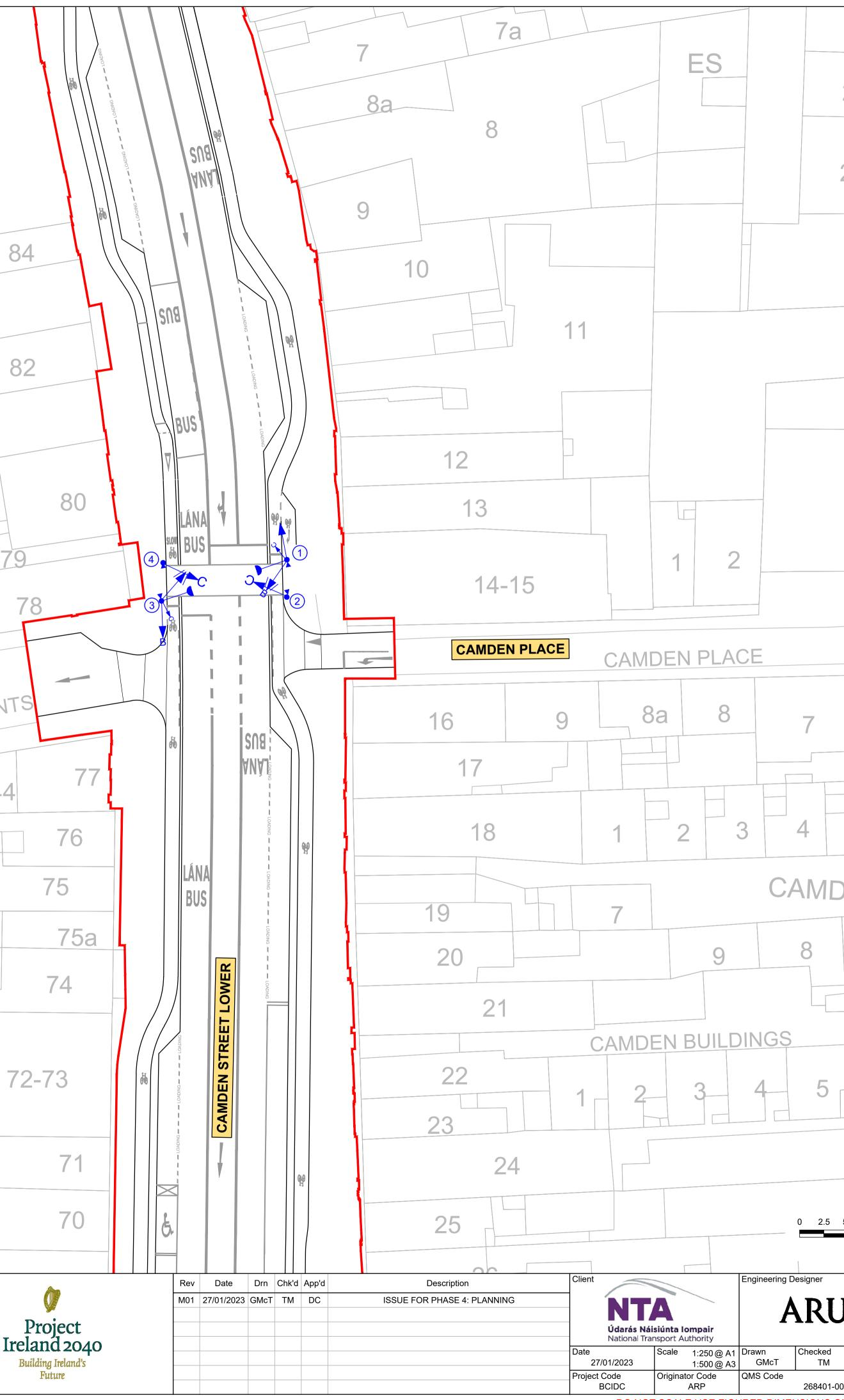
DO NOT SCALE USE FIGURED DIMENSIONS ONLY



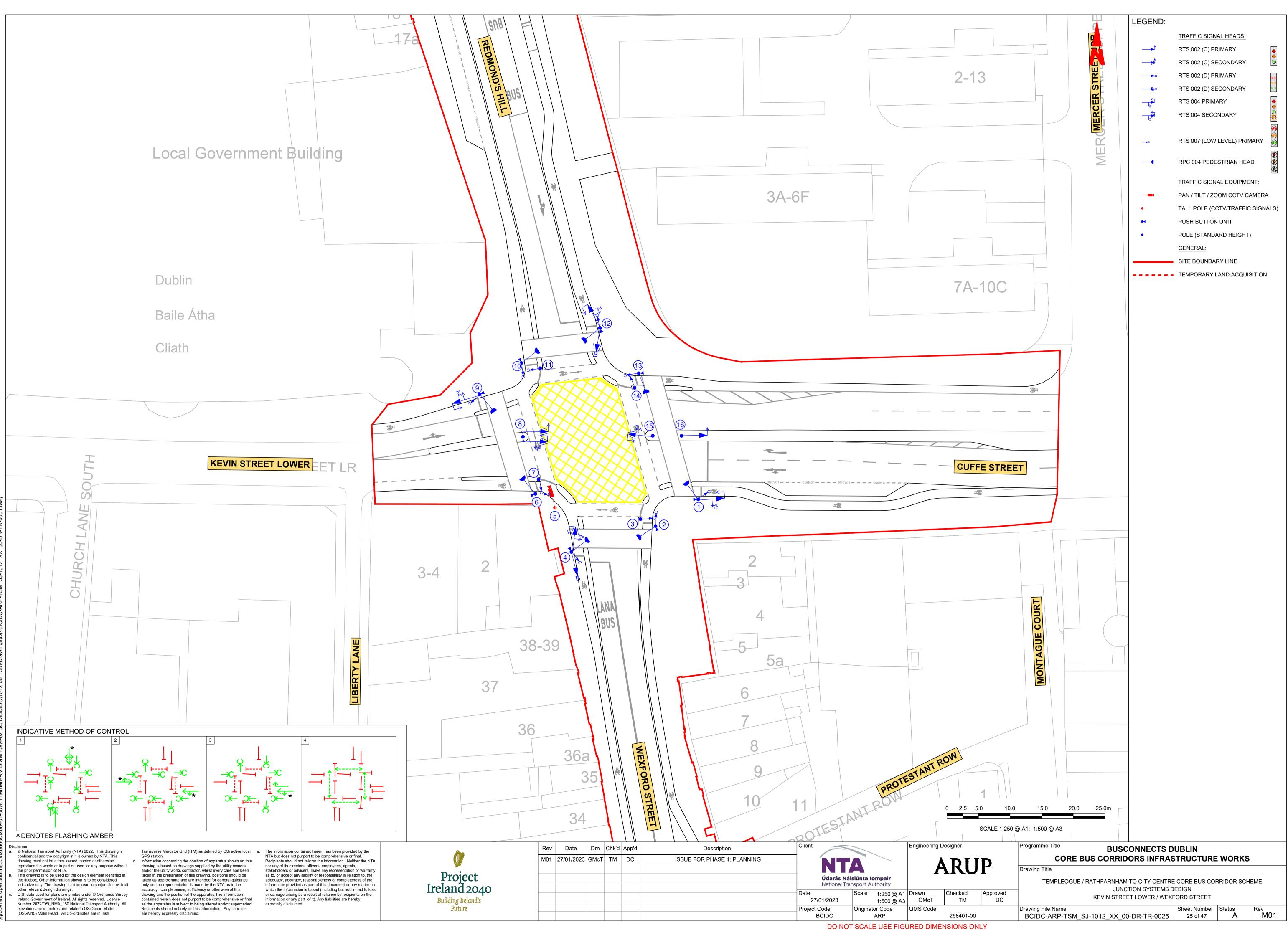




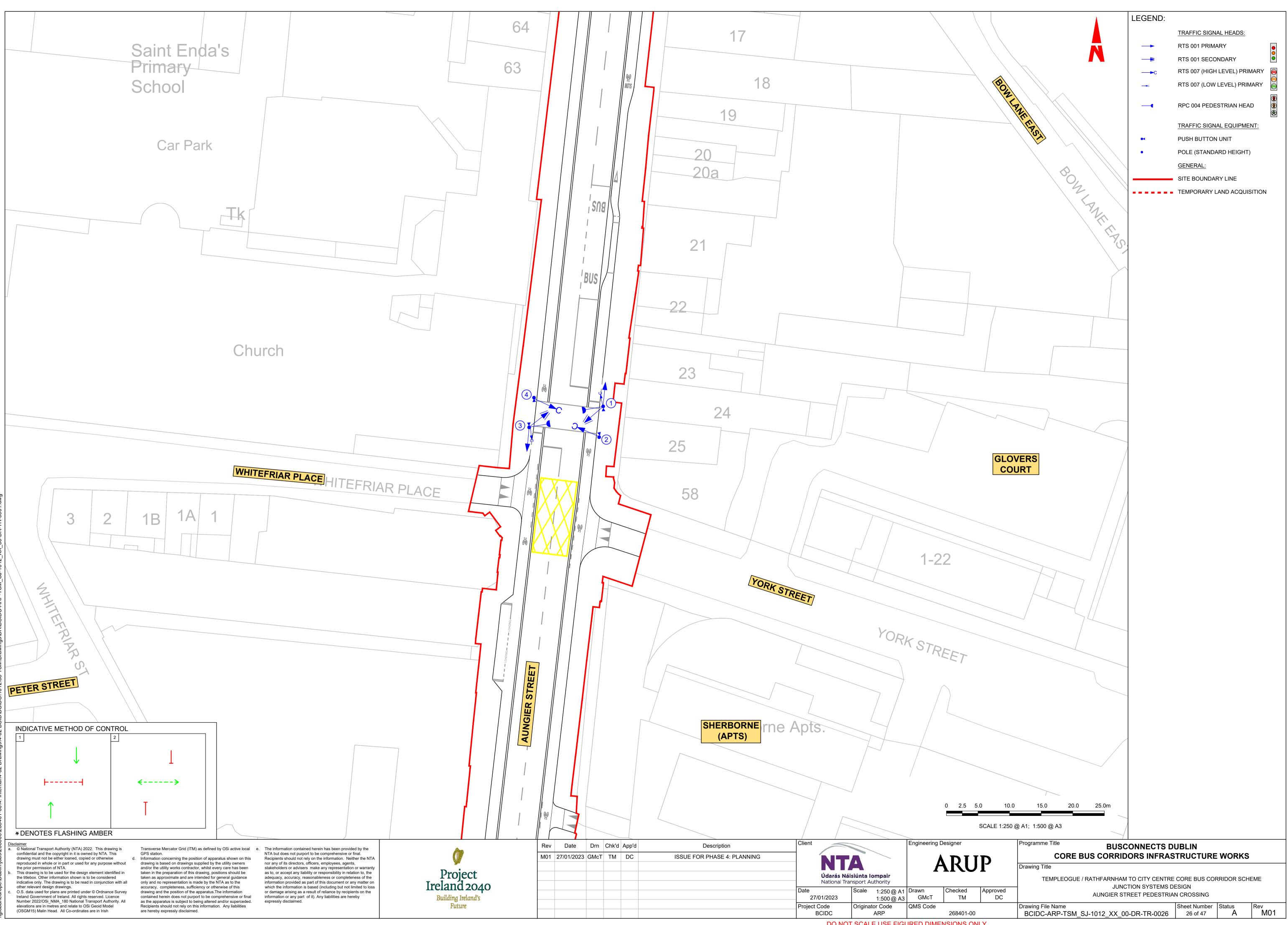




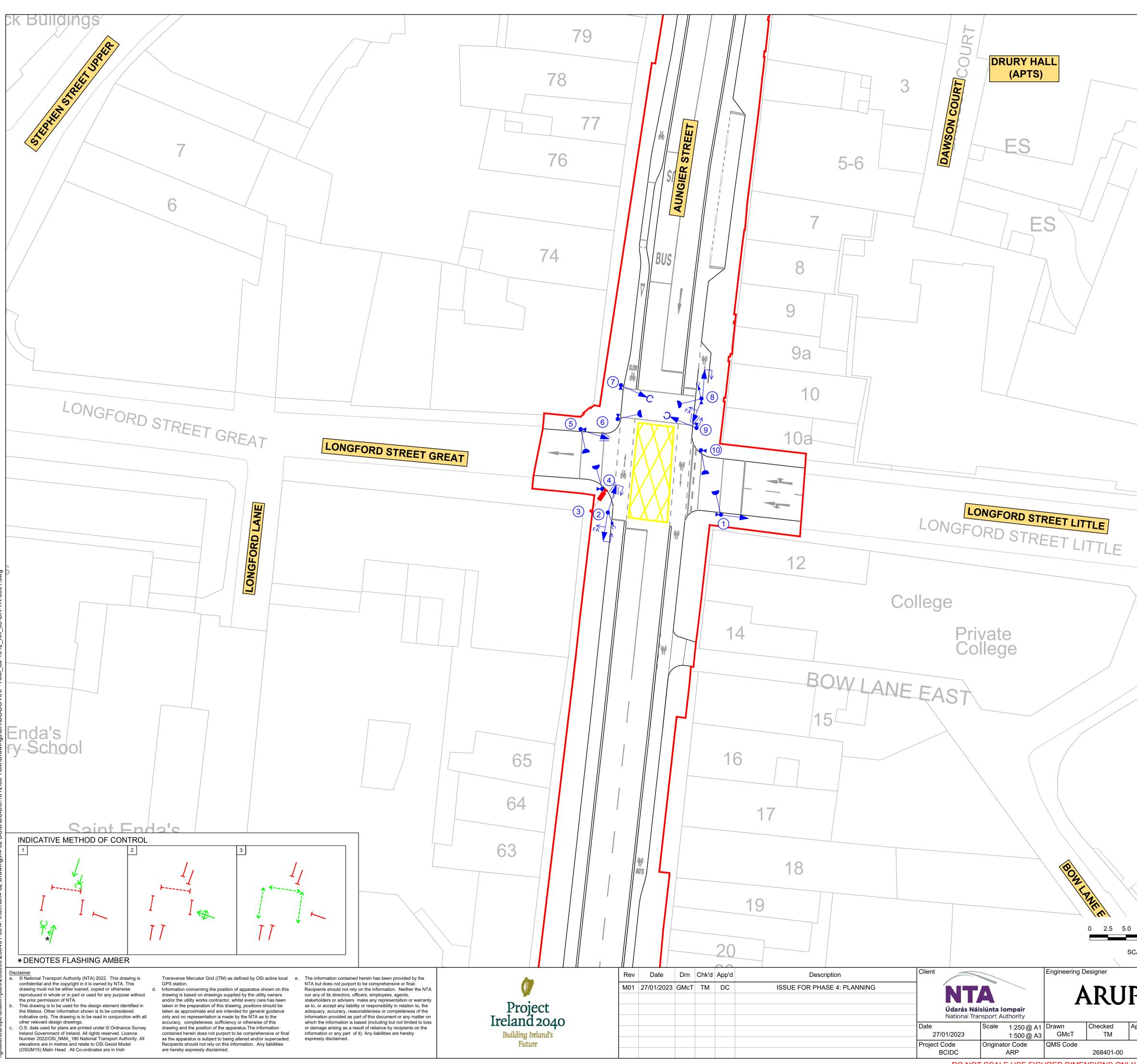
		LEGEND:			
			TRAFFIC SIGNA		_
	Ň	-	RTS 001 PRIMA		
21		>	RTS 001 SECON		
			RTS 002 (D) SE		BUS BUS
		→C	RTS 007 (HIGH RTS 007 (LOW I		67
22		→ °	RPC 004 PEDES		
			TRAFFIC SIGNA		
		•	PUSH BUTTON	UNIT	
		•	POLE (STANDA	RD HEIGHT)	
			<u>GENERAL:</u>		
			SITE BOUNDAR		TION
6					
	6				
5	6				
EN V	ILLAS				
- W					
7					
6					
5.0 10.0	15.0 20.0 25.0m				
SCALE 1:250 @) A1; 1:500 @ A3				
Ρ	CORE BUS CORRID	ORS INFRAS	TRUCTURE	WORKS	
-	TEMPLEOGUE / RATHFARNHAM			RIDOR SCHEI	ME
Approved DC	CAMDEN STREET LO	TION SYSTEMS DE WER / PLEASANTS	S STREET JUNC		
	Drawing File Name BCIDC-ARP-TSM_SJ-1012_XX_00	-DR-TR-0024	Sheet Number 24 of 47	Status A	^{Rev} M01



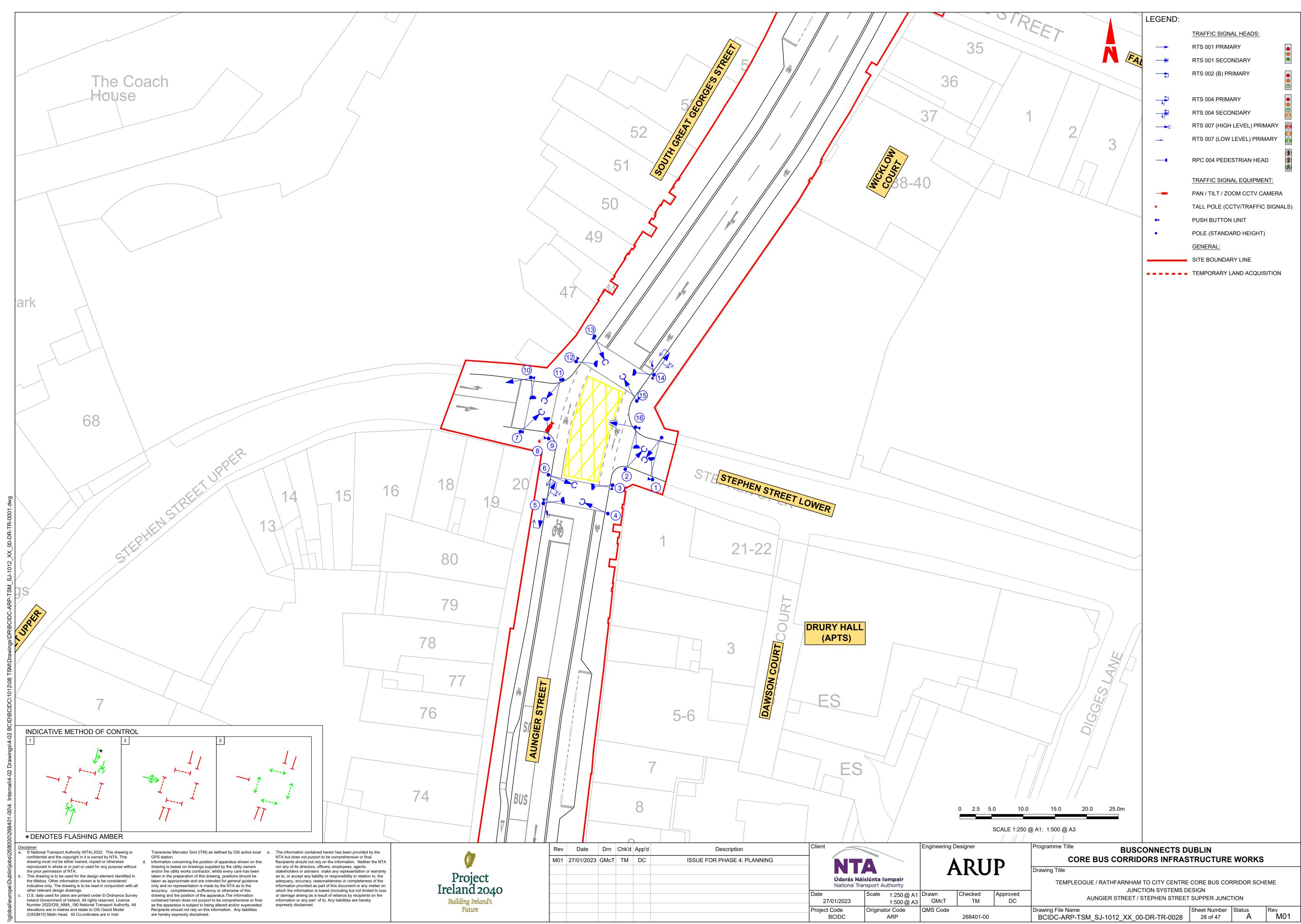
\\global\europe\Dublin\jobs\268000\268401-00\4. Internal\4-02 Drawings\4-02 BCID\BCIDC\1012\08 TSM\Drawings\DR\BCIDC-ARP-TSM_SJ-1012_X

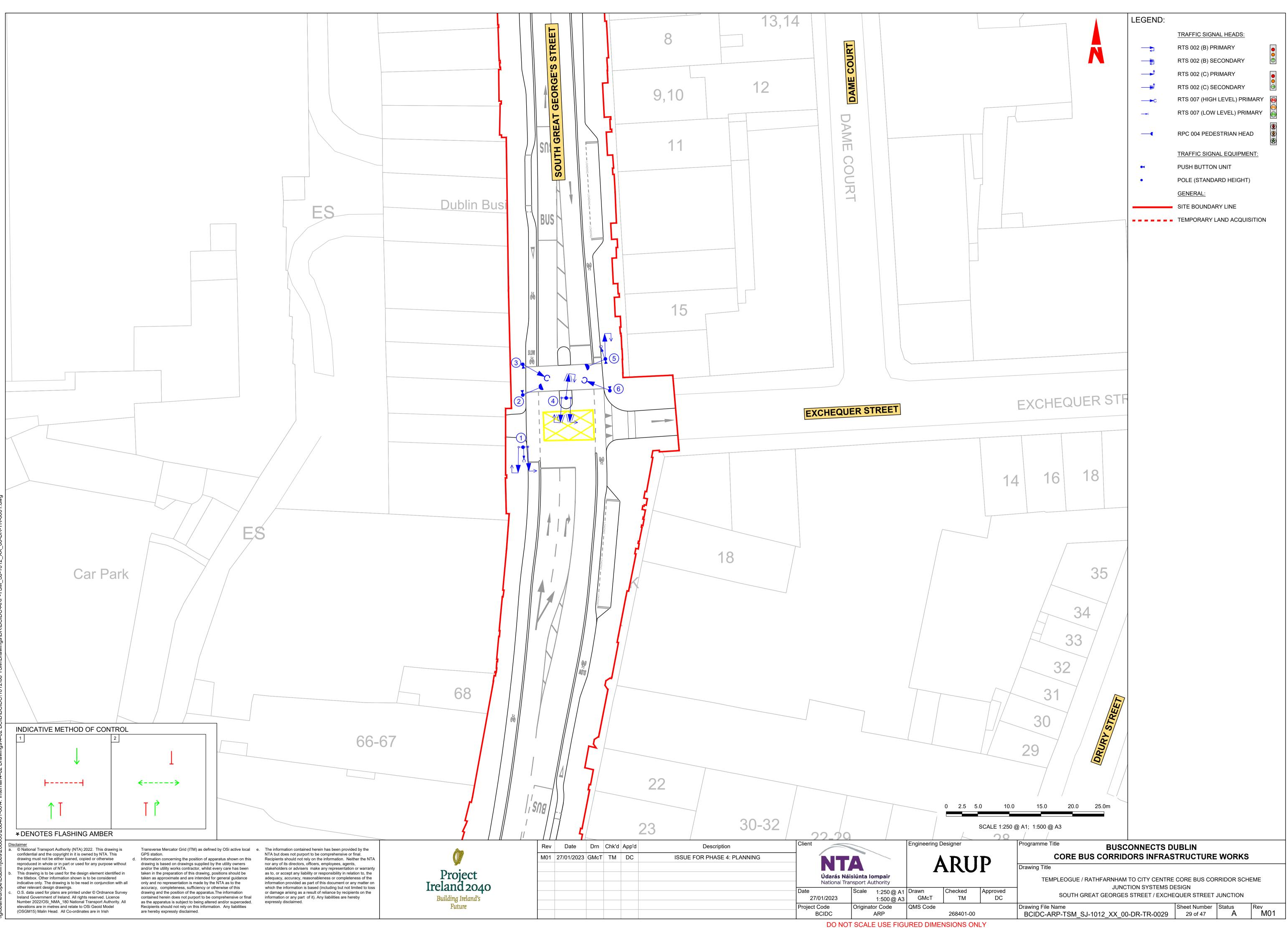


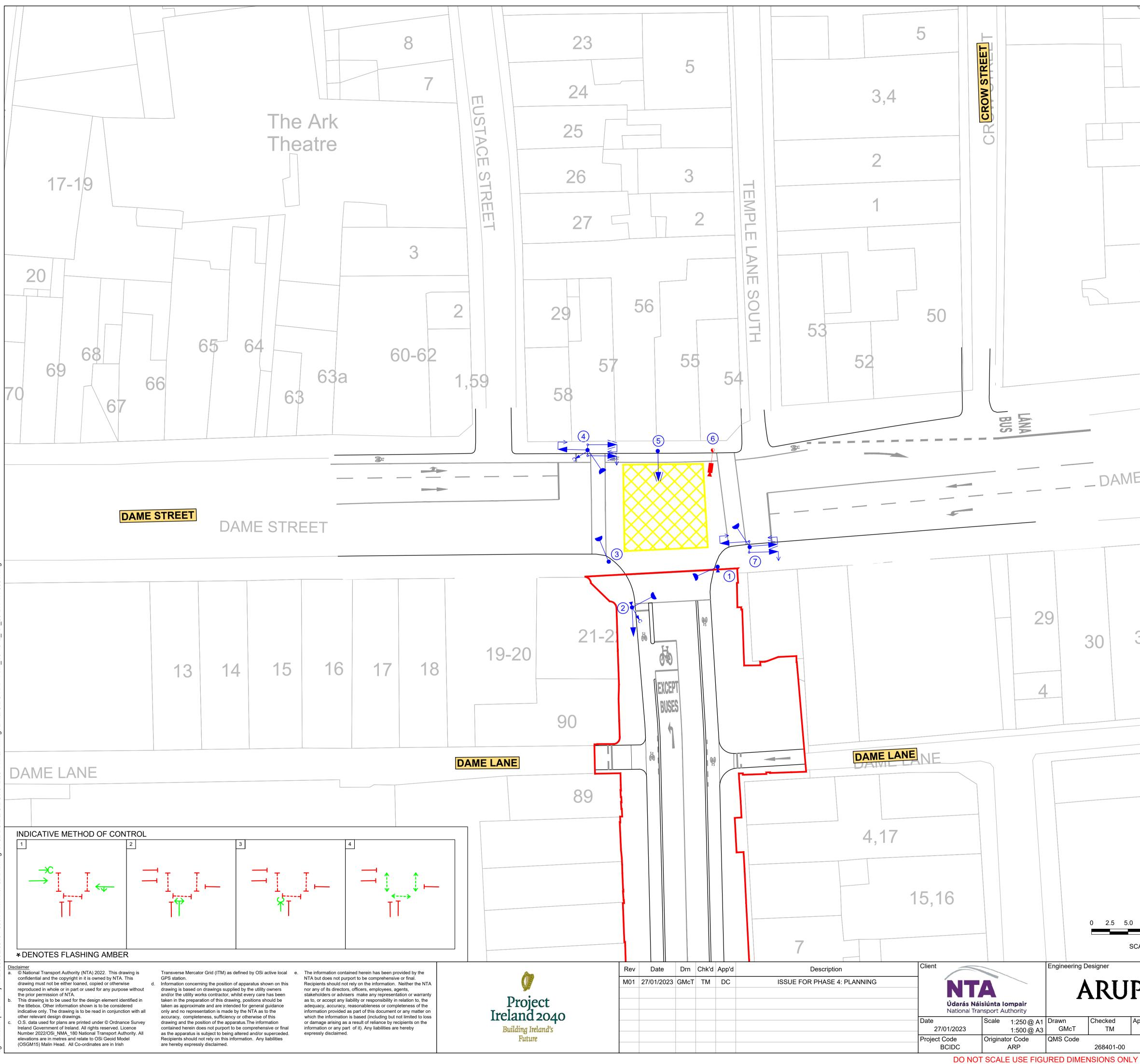
DO NOT SCALE USE FIGURED DIMENSIONS ONLY



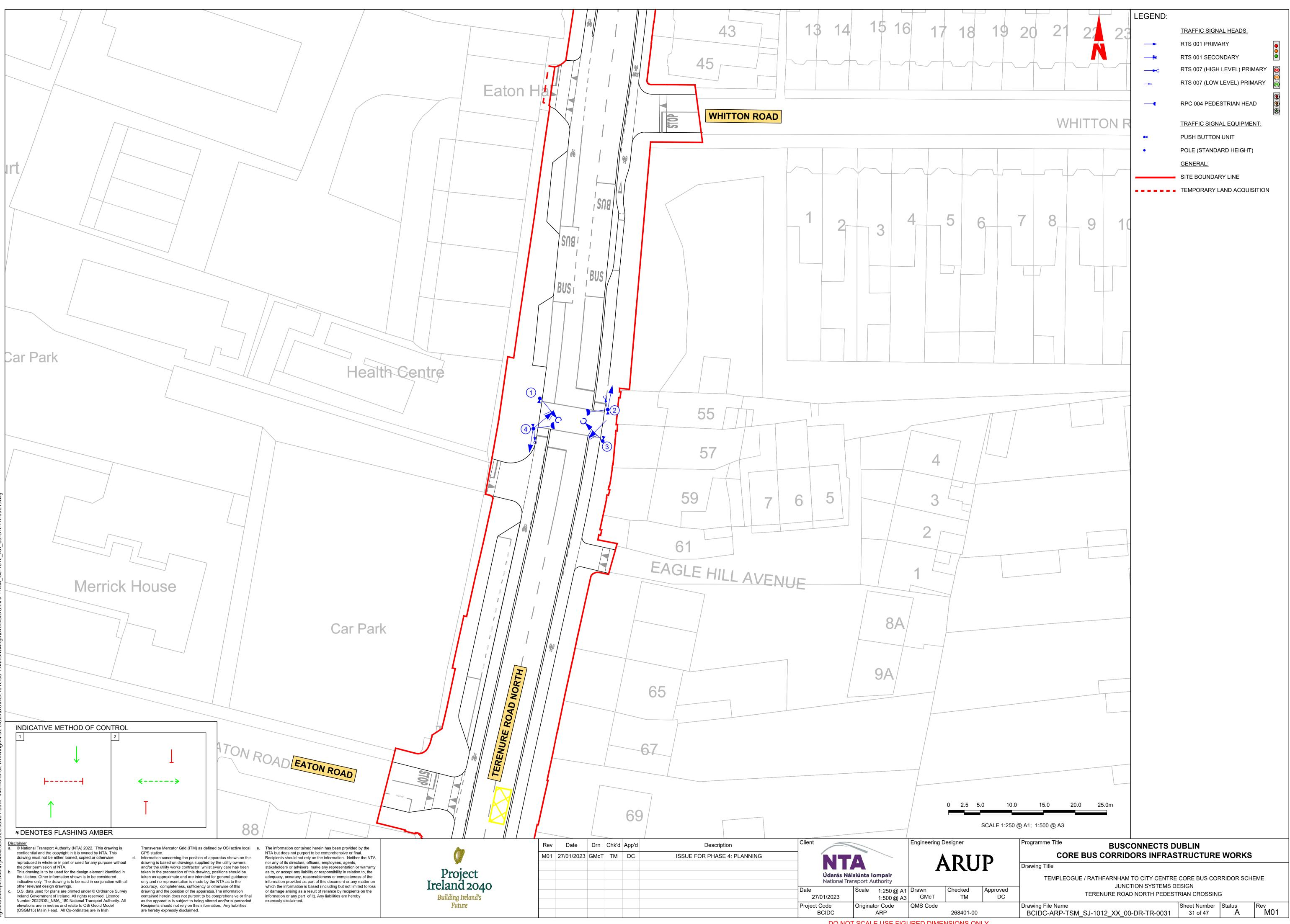
		LEGEND:	
			TRAFFIC SIGNAL HEADS:
		-	RTS 001 PRIMARY
			RTS 001 SECONDARY
	/		RTS 002 (B) PRIMARY
			RTS 004 PRIMARY
			RTS 007 (HIGH LEVEL) PRIMARY
		~C	
		/•	RPC 004 PEDESTRIAN HEAD
/			<u>TRAFFIC SIGNAL EQUIPMENT:</u> PAN / TILT / ZOOM CCTV CAMERA
		●	TALL POLE (CCTV/TRAFFIC SIGNALS)
		-	PUSH BUTTON UNIT
		•	POLE (STANDARD HEIGHT)
			GENERAL:
			SITE BOUNDARY LINE
			TEMPORARY LAND ACQUISITION
	$\zeta / / / K$		
	$\neg \downarrow$		
	///////		
/	// / /		
	/ / /		
	× /		
	N N		
	S		
4	<u>U</u>		
129			
		~	
//	\rightarrow		
5.0 10.0	15.0 20.0 25.0m		
SCALE 1:250 @) A1; 1:500 @ A3		
^	Programme Title		
	DU	ISCONNECTS D RIDORS INFRAS	UBLIN STRUCTURE WORKS
P	Drawing Title		
		HAM TO CITY CENTRE UNCTION SYSTEMS D	CORE BUS CORRIDOR SCHEME
Approved DC		ET / LONGFORD STREE	
	Drawing File Name		Sheet Number Status Rev



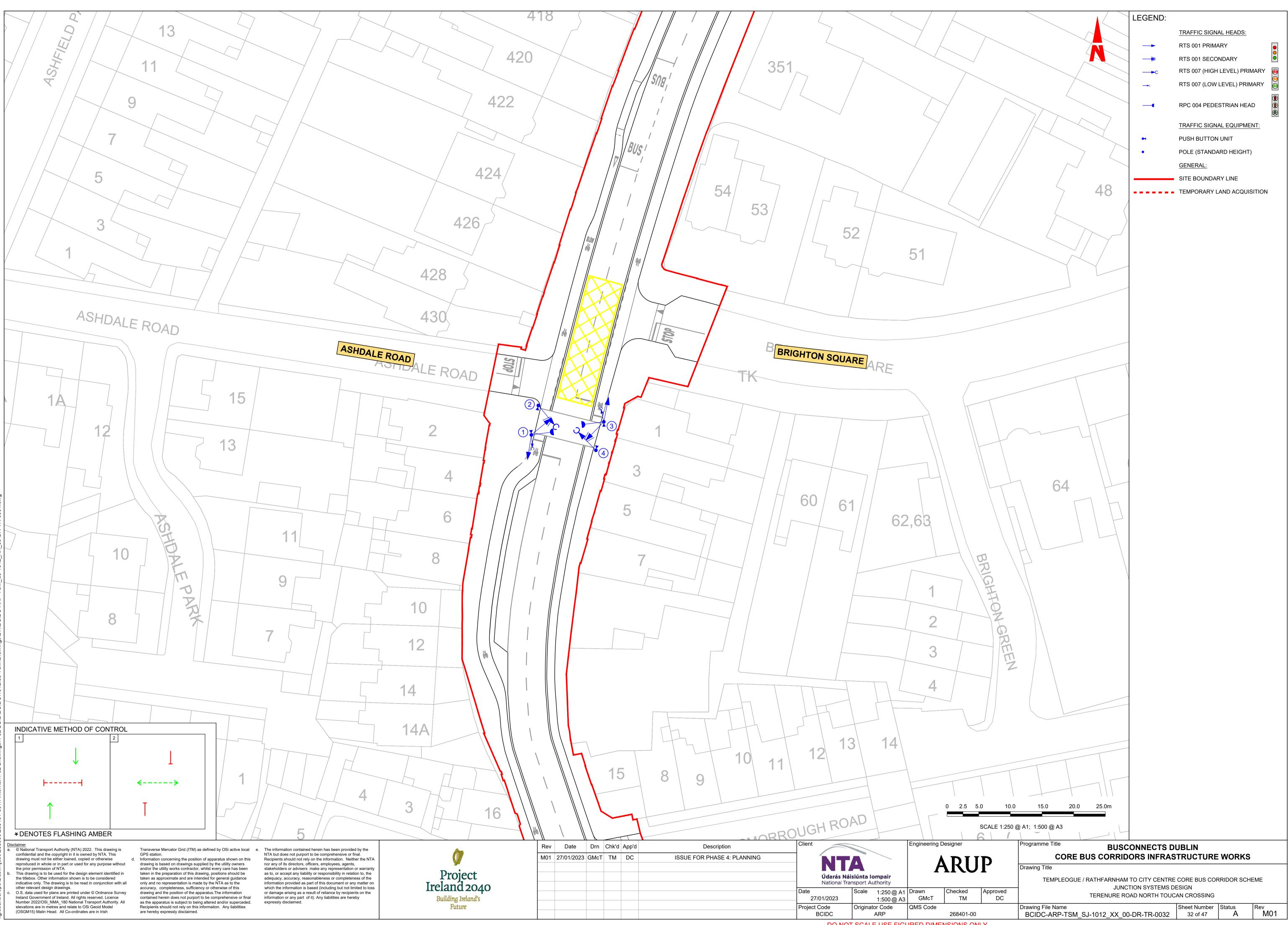


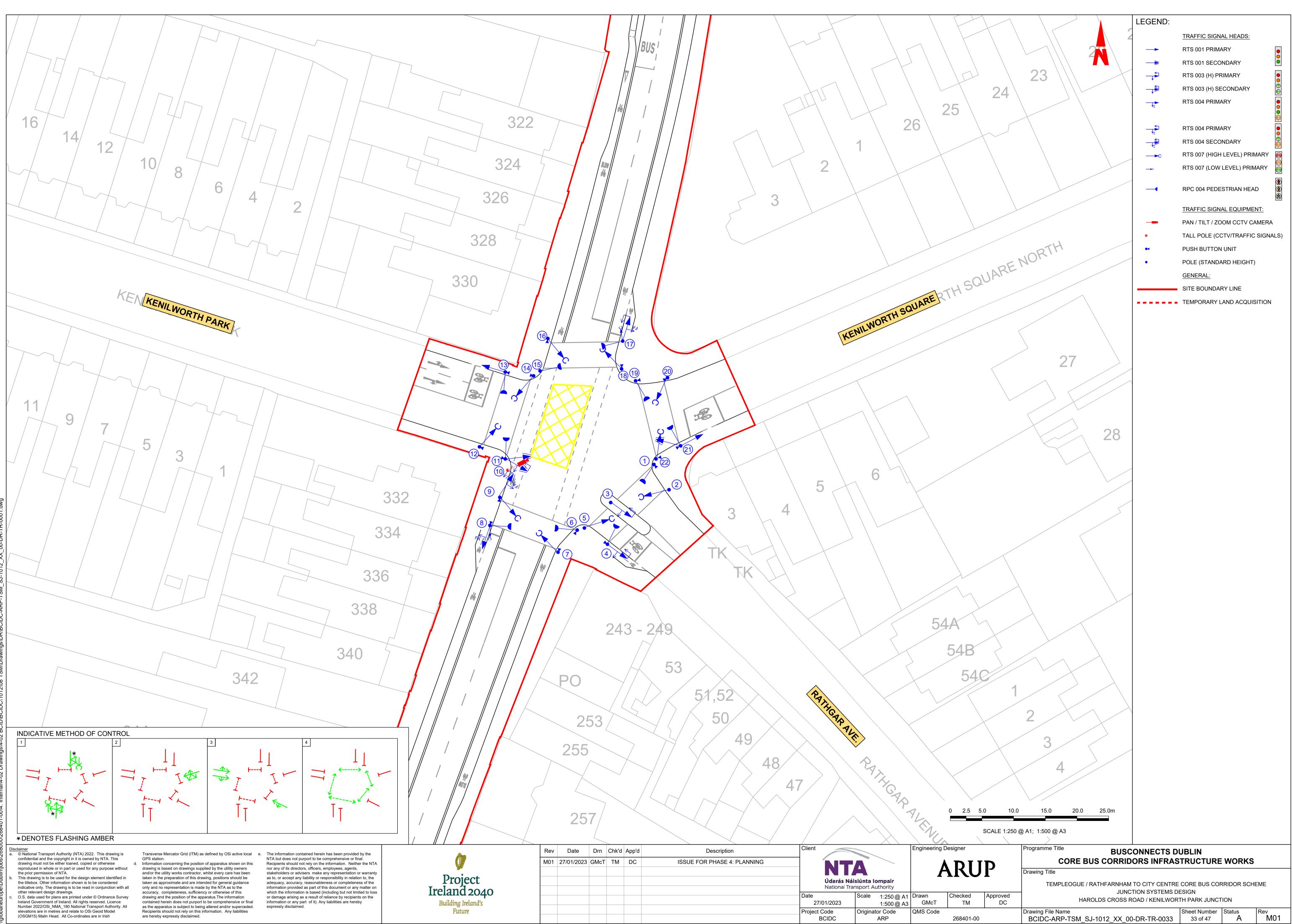


4 3 2 1	COPE STREET		LEGEND:	TRAFFIC SIGNA RTS 001 PRIMA RTS 001 SECO RTS 002 (A) PR RTS 002 (A) SE RTS 002 (B) PR RTS 002 (B) SE RTS 007 (LOW RPC 004 PEDE TRAFFIC SIGNA PAN / TILT / ZO TALL POLE (CO PUSH BUTTON POLE (STANDA GENERAL: SITE BOUNDAF TEMPORARY L	ARY NDARY MARY CONDARY	D
ME STR	REET					
31 D/	32 MELA	33-34 NE				
JP Approved	Drawing Title	DRE BUS CORRID	I TO CITY CENTRE	CORE BUS COF	RRIDOR SCHE	EME
DC	Drawing File Nam BCIDC-ARP-			Sheet Number 30 of 47	Status A	Rev M01

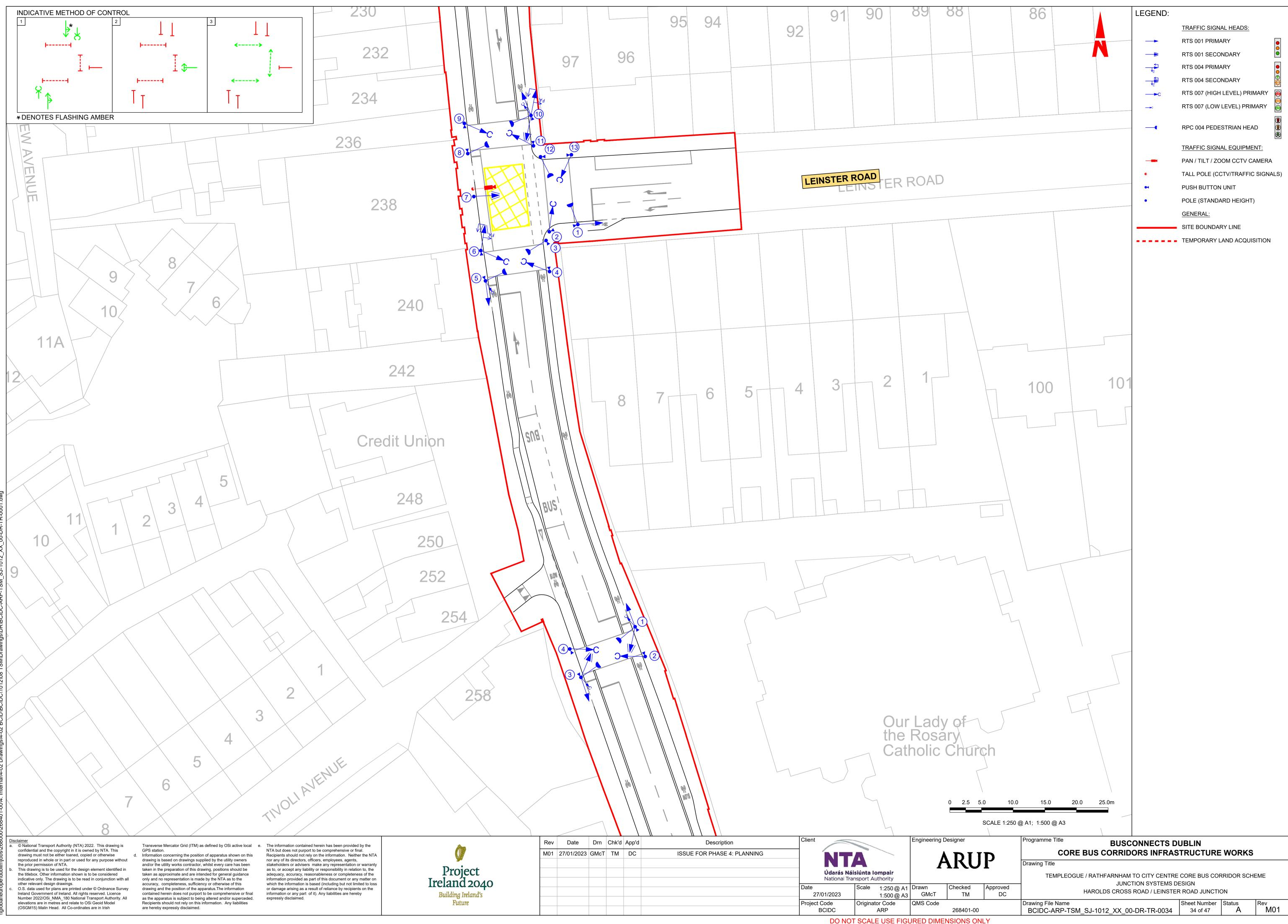


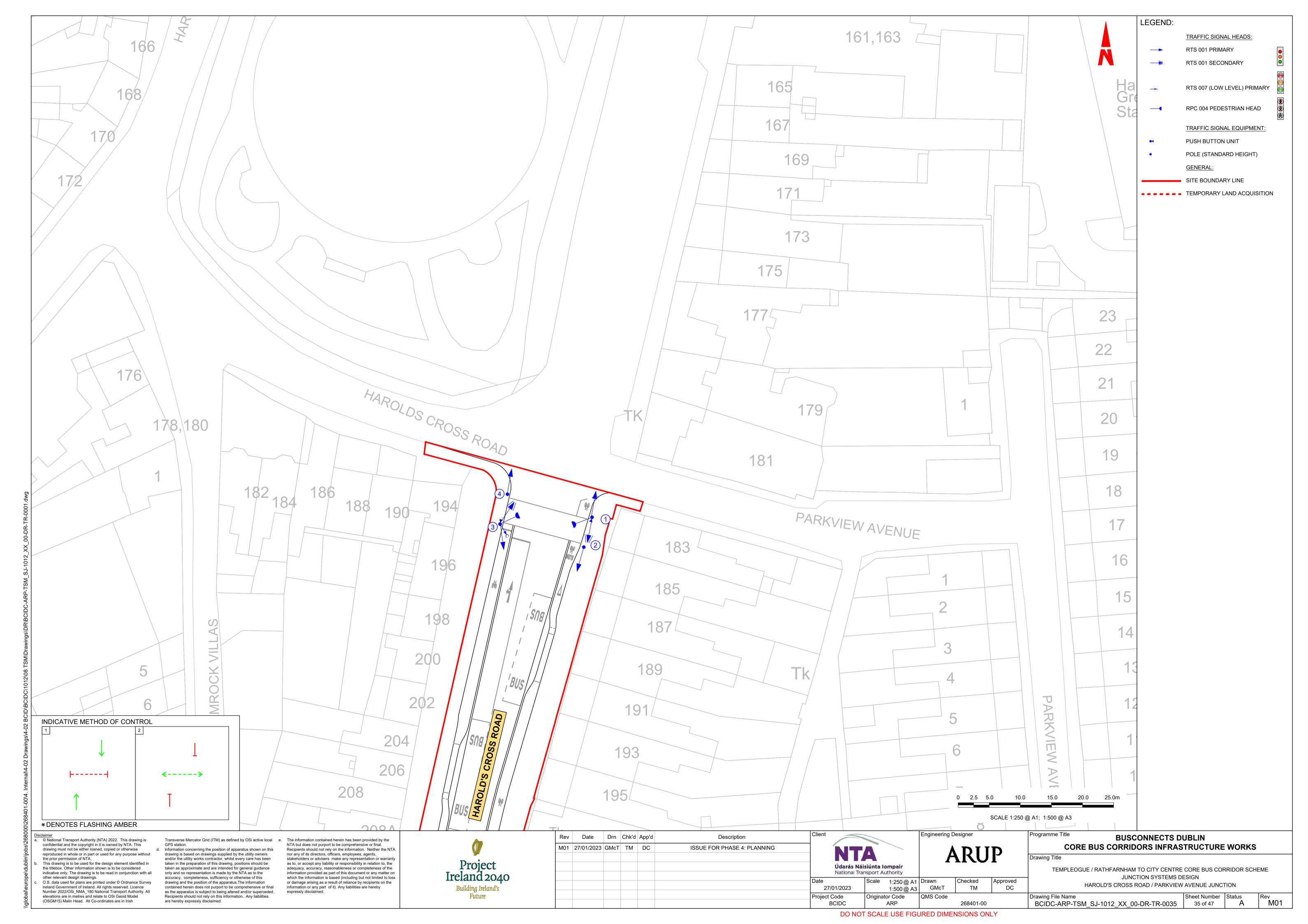
DO NOT SCALE USE FIGURED DIMENSIONS ONLY

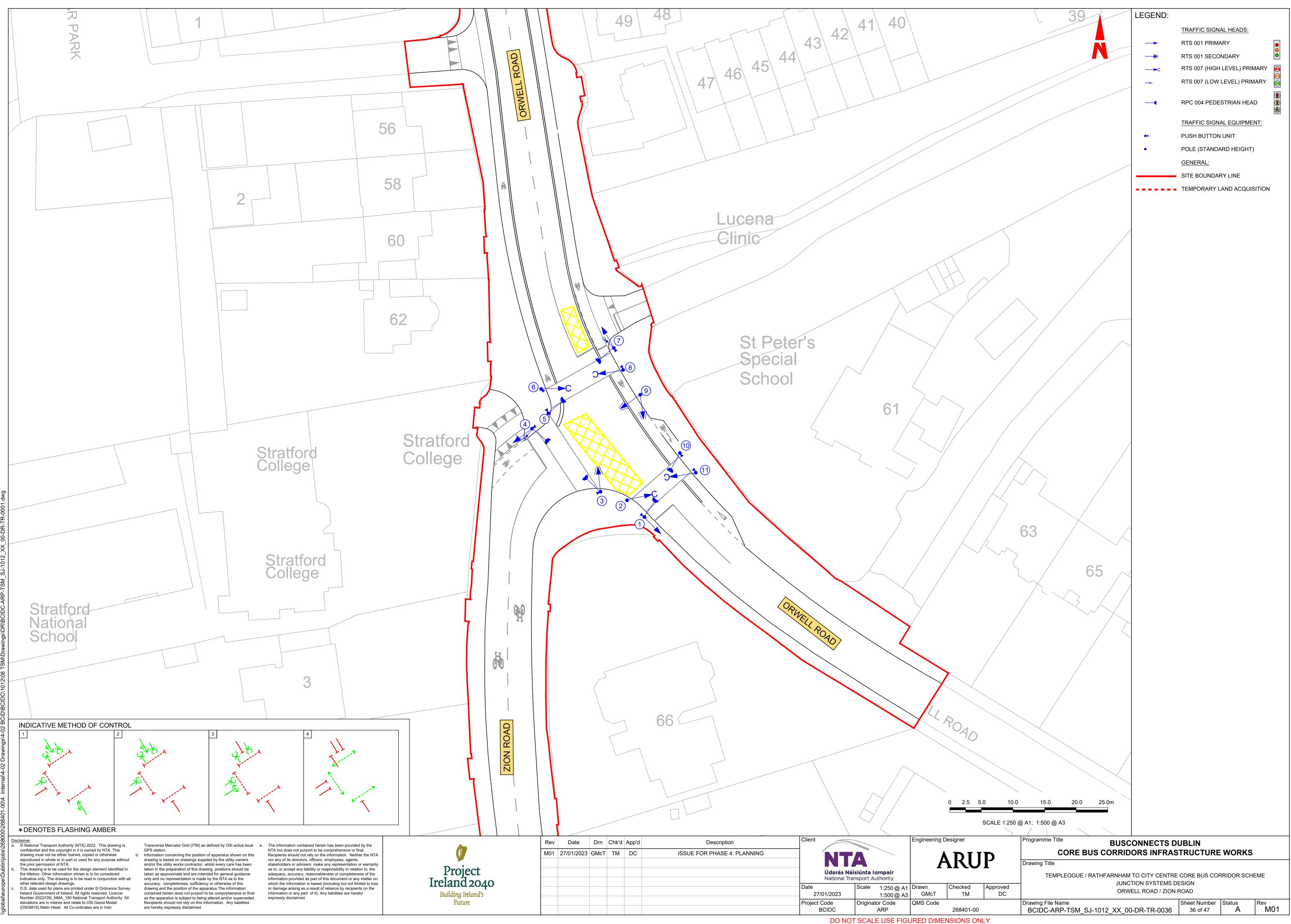




	Rev	Date	Drn	Chk'd	App'd	Description	Client				Engineering D	esigner	
40 's	M01	27/01/2023	GMcT	ТМ	DC	ISSUE FOR PHASE 4: PLANNING	NTA		A	RU			
								Údarás Náisiúnta Iompair National Transport Authority				-	
							Date 27/01	1/2023	Scale	1:250 @ A1 1:500 @ A3	Drawn GMcT	Checked TM	ľ
							Project Co BC	ode IDC	•	or Code ARP	QMS Code	268401-00	





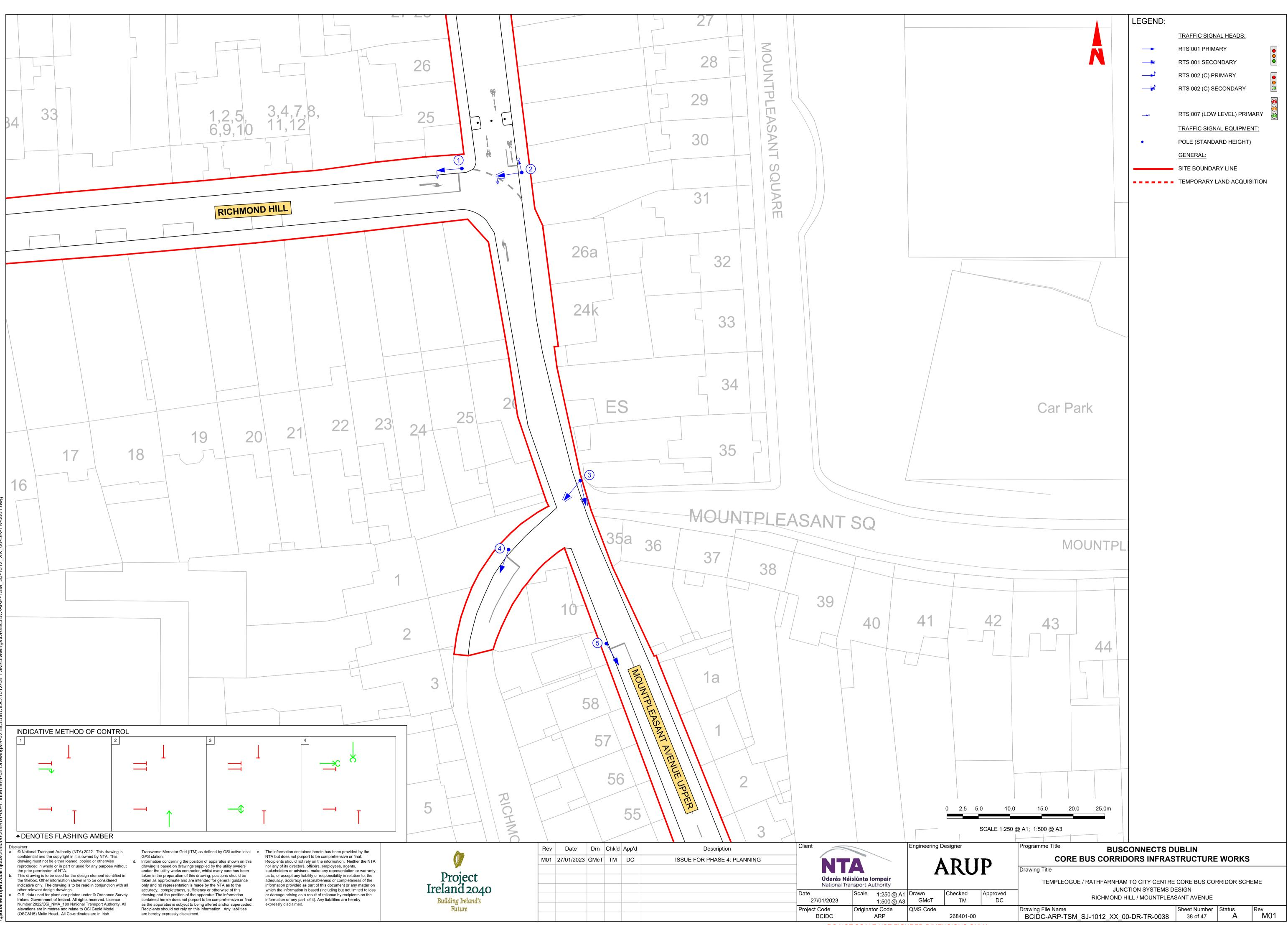


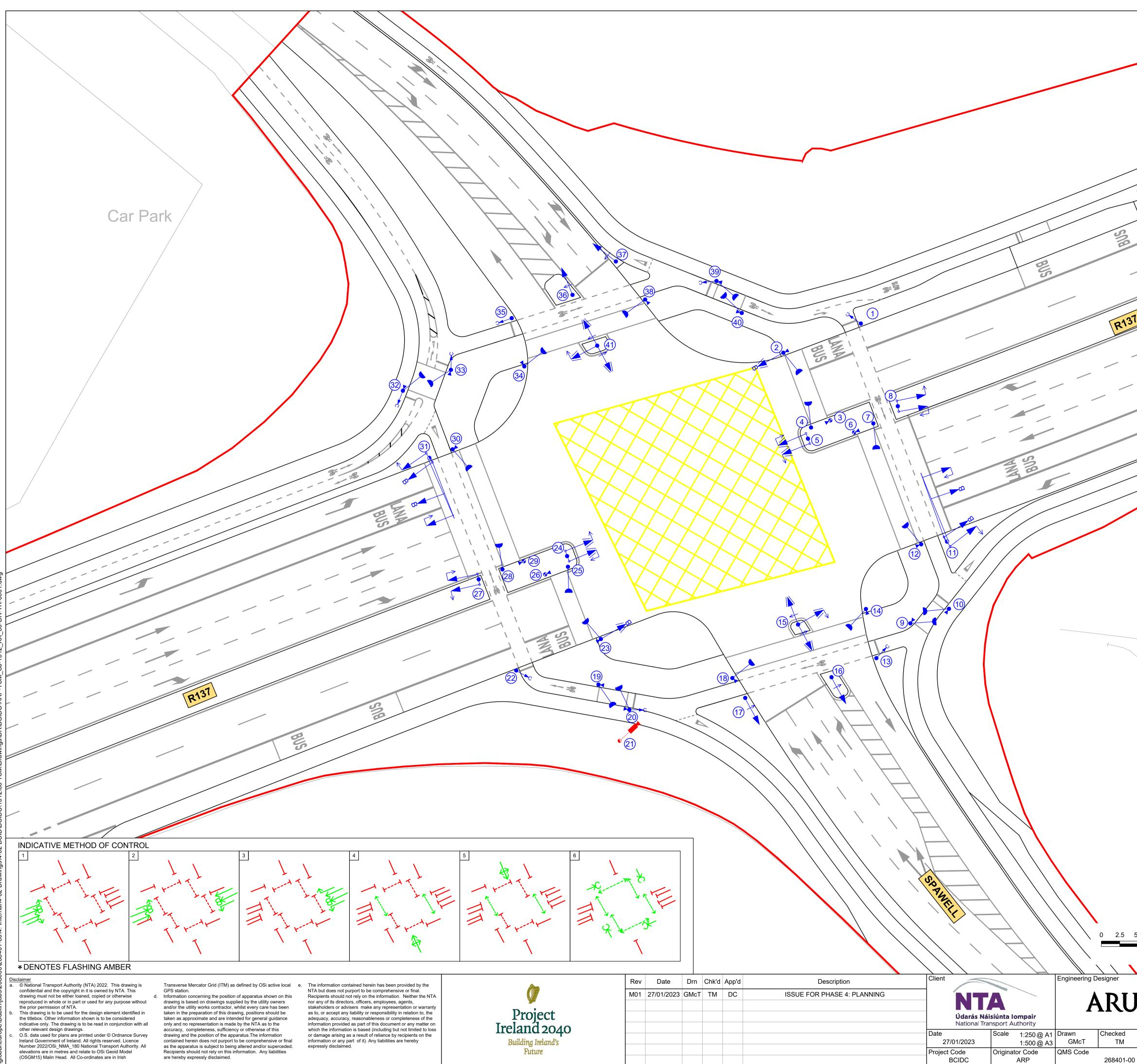


14	1B		
	6	5	
		DARTRY ROAD	
1	Client		
PHASE 4: PLANNING	Date 27/01/2023 Project Code BCIDC	siúnta lompair nsport Authority Scale 1:250 @ A1 1:500 @ A3 Originator Code ARP	Engineering Designer ARU Drawn Checked GMcT TM QMS Code 268401-00

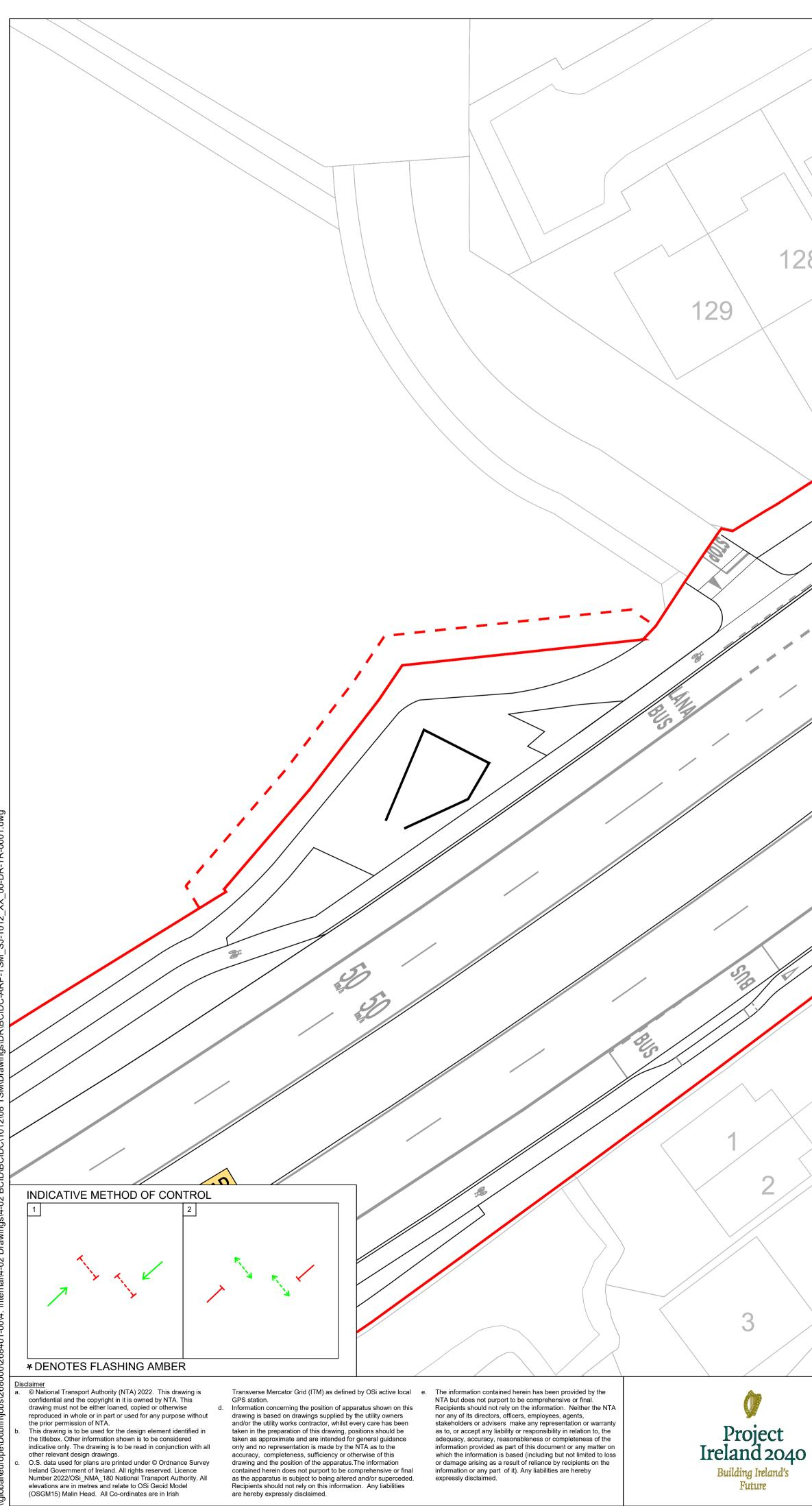
DO NOT SCALE USE FIGURED DIMENSIONS ONLY

PAEr	LEGEND:			
	• • •	TRAFFIC SIGN	AL HEADS:	
		RTS 001 PRIMA		
	 ►	RTS 001 SECO		
		RTS 002 (A) SE	CONDARY	
	₽	RTS 002 (C) SE	CONDARY	• •
		RTS 004 PRIMA	ARY	
		RPC 004 PEDE	STRIAN HEAD	? ? !
	~	TRAFFIC SIGN		<u>II:</u>
	~	PUSH BUTTON		
		<u>GENERAL.</u> SITE BOUNDA	RY LINE	
		TEMPORARY L		TION
Car				
Car				
PALMERSTON PARK				
PALMERSTON FARM				
0 2.5 5.0 10.0 15.0 20.0 25.0m				
SCALE 1:250 @ A1; 1:500 @ A3				
Drogromma Titla				
	ONNECTS DI ORS INFRAS		WORKS	
CORE BUS CORRID Drawing Title				
	TO CITY CENTRE		RRIDOR SCHE	ME
TM DC HIGHFIELD RC	DAD / RATHMINES	ROAD UPPER		
Drawing File Name 268401-00 BCIDC-ARP-TSM_SJ-1012_XX_000	-DR-TR-0037	Sheet Number 37 of 47	Status A	Rev M01





		LEGEND:			
			TRAFFIC SIGN	AL HEADS:	
			RTS 001 PRIMA	RY	
		_	RTS 001 SECO	NDARY	
		_ ↑ ►	RTS 003 (A) PR	IMARY	
			RTS 003 (A) SE		
			RTS 002 (B) PR		
			RTS 002 (B) SE	CONDARY	
		_ ^	RTS 002 (C) PR	IMARY	
		€	RTS 002 (C) SE	CONDARY	Θ
		—— ▶∞	RTS 002 (D) PR	IMARY	BUS
SF -		— ▶∞	RTS 002 (D) SE	CONDARY	BUS BUS
					<u></u>
	-		RTS 007 (LOW		ARY 👧
		 ►C			
			RPC 004 PEDE	STRIAN HEAI	
					Ŕ
			TRAFFIC SIGN	AL EQUIPME	NT:
	ROAD		PAN / TILT / ZO	OM CCTV CA	MERA
-0	GUEN	Ð	TALL POLE (CC	TV/TRAFFIC	SIGNALS)
TEMPLEY	GUE ROAD		MAST ARM (VA		
	///)
		•1	PUSH BUTTON		
/		•	POLE (STANDA	RD HEIGHT)	
		9	SMALL POLE		
/		\otimes	POLE NUMBER		
			GENERAL:		
			SITE BOUNDAF	RYLINE	
			TEMPORARY L		
5.0 10.0	15.0 20.0 25.0m				
SCALE 1:250 @) A1; 1:500 @ A3				
	Programme Title				
		ONNECTS DI ORS INFRAS		WORKS	
JP	Drawing Title				
-	TEMPLEOGUE / RATHFARNHAM	TO CITY CENTRE	CORE BUS COR	RIDOR SCH	EME
Approved	JUNC	FION SYSTEMS DE	ESIGN		
DC	TEMPLEOGUE RO	AD / WELLINGTON			
)	Drawing File Name BCIDC-ARP-TSM_SJ-1012_XX_00	-DR-TR-0039	Sheet Number 39 of 47	Status A	Rev M01



			10/			
			\ 124			
		12	5			
		26				
	107					
	127					
					*	
128		\ \				
				SPA		
				e		
			BUS			
			/ //			
	2					<u></u>
- M						
	V U A	6		E SPE		
		5				
1 /	3					
				\$		
			V 8			
			8			
					5	
S		>				
May		- ETUP				
						1
			CHER			
				astownz.		
				ON		
			~	1		
\times						
	/	\searrow				
2						
	/					
		\searrow				0 2.5 5.0
//	\checkmark					S
	Rev Date Drn	Chk'd App'd	Description	1	Client	Engineering Designer
	M01 27/01/2023 GMc ⁻		ISSUE FOR PHASE 4		NTA	ARU
ct 2040					Údarás Náisiúnta Iomp National Transport Autho	air ity
2040						50 @ A1 Drawn Checked /

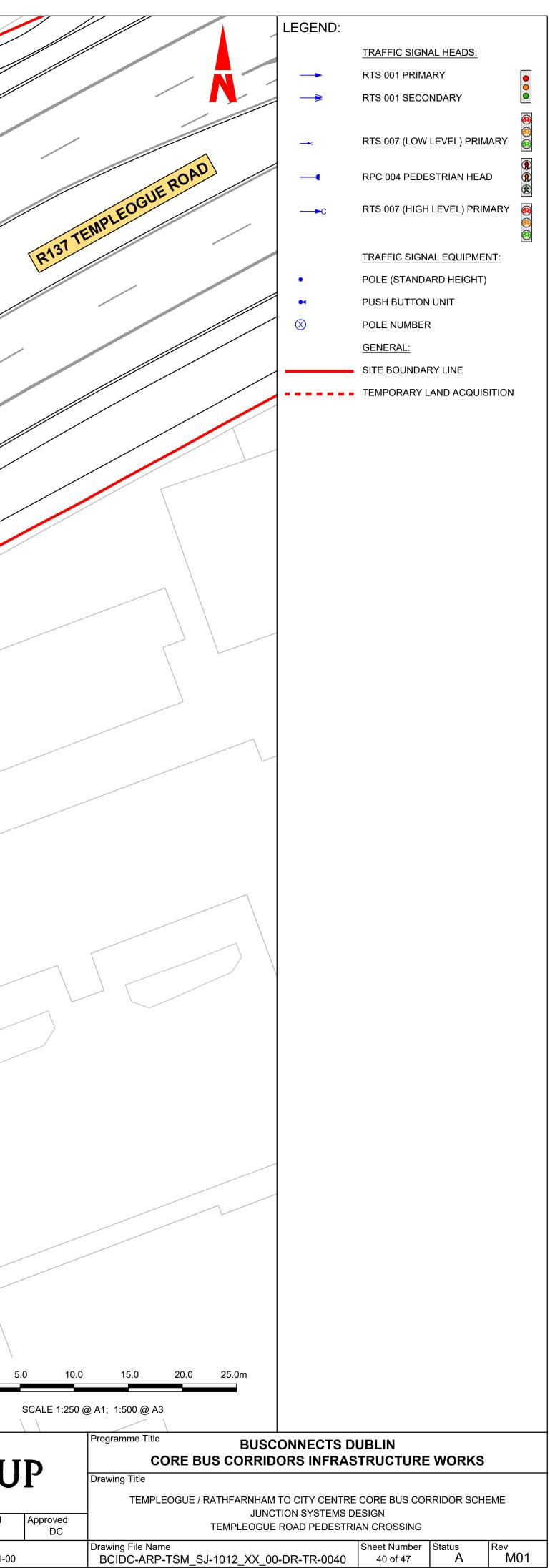
GMcT

Scale 1:250@A1 Drawn

1:500 @ A3

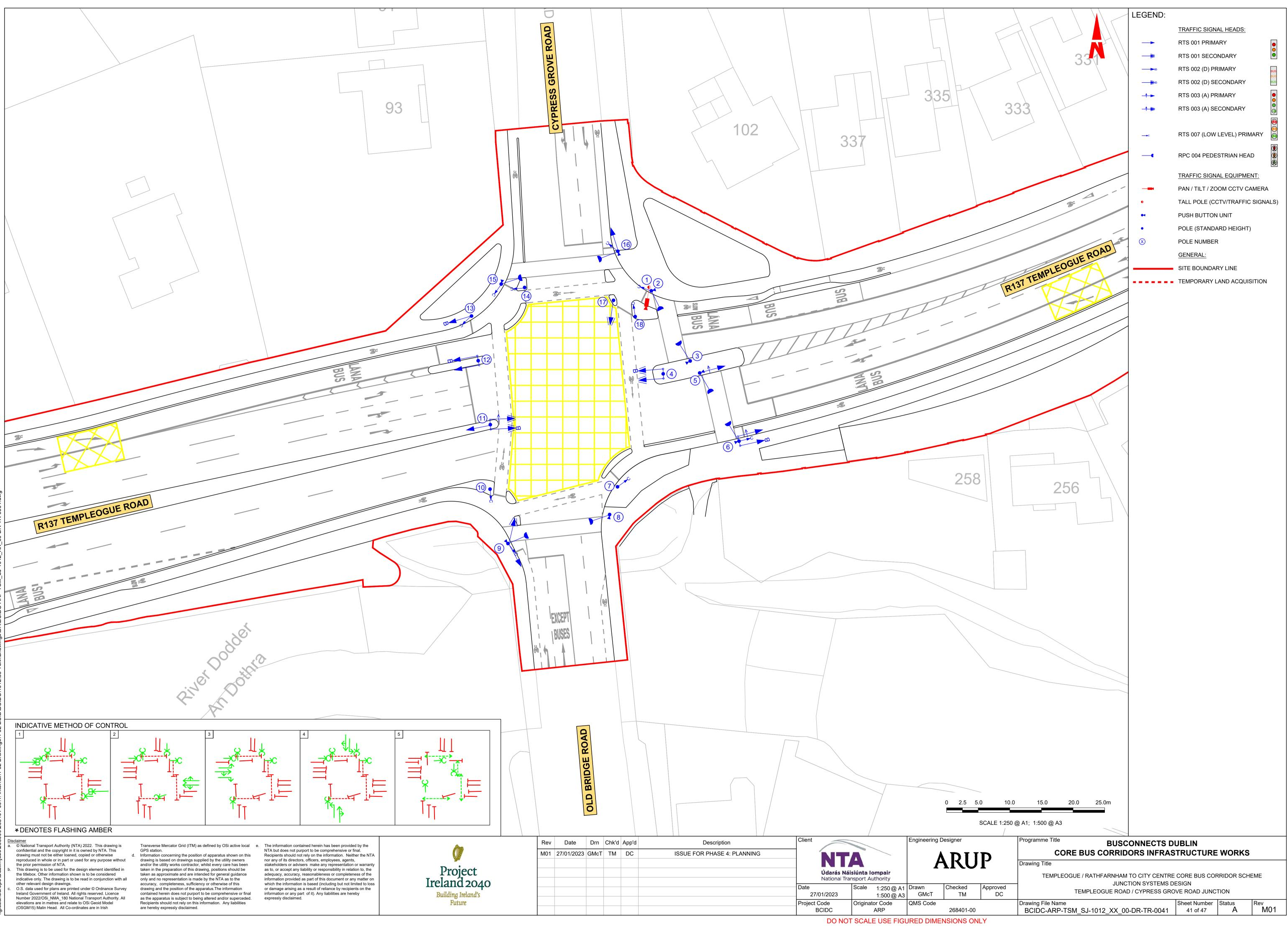
27/01/2023

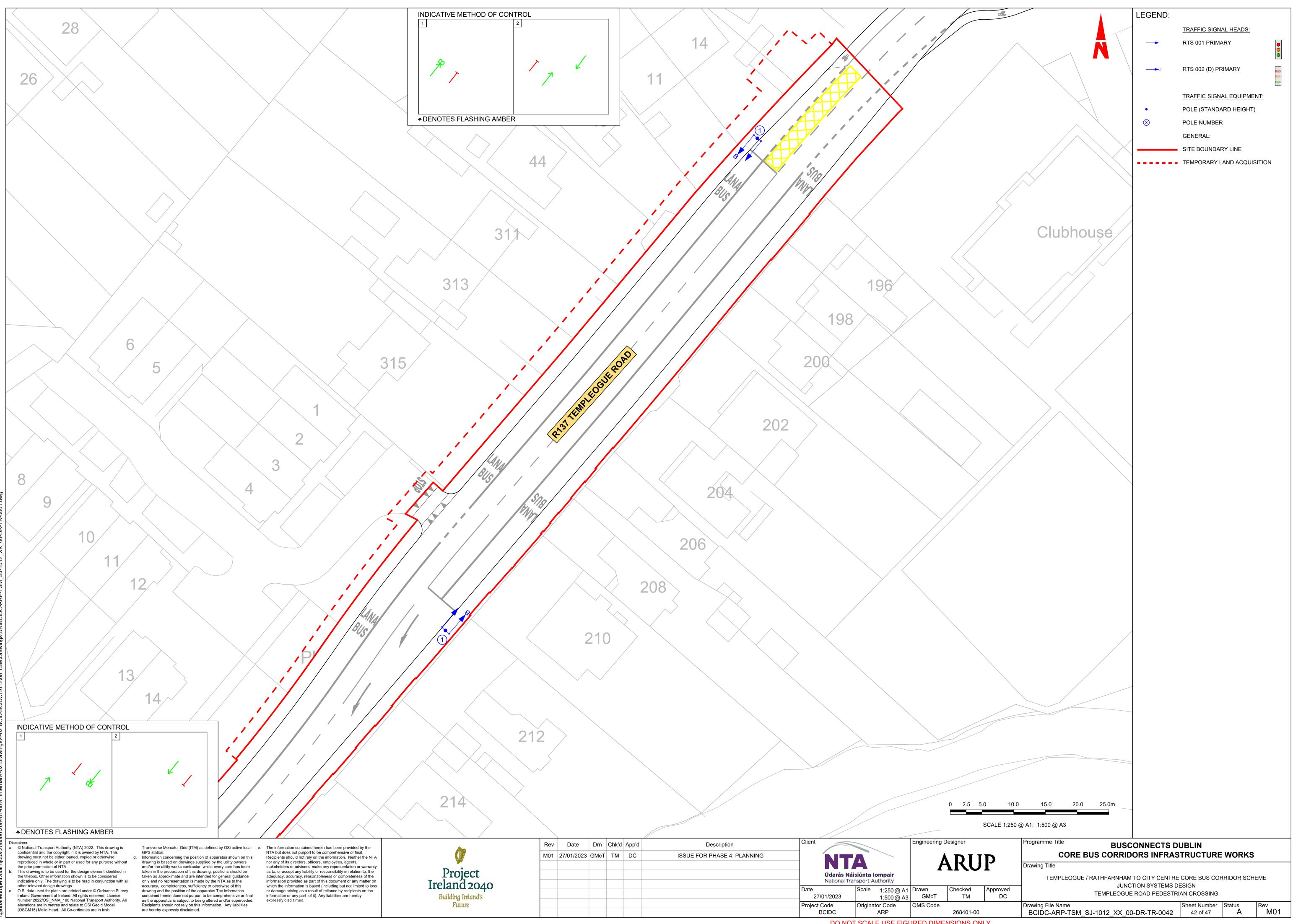
Project Code



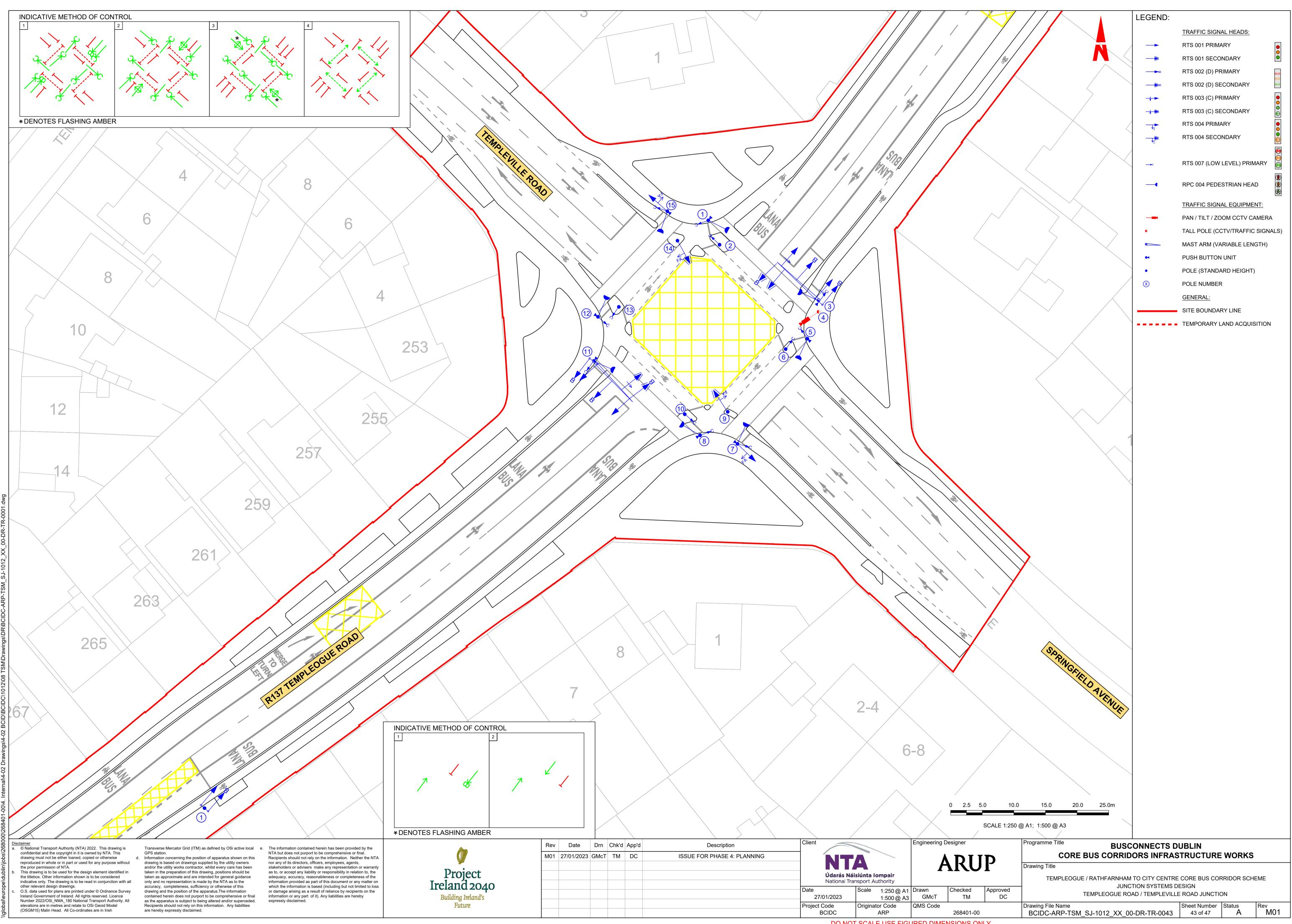
Checked

ТМ

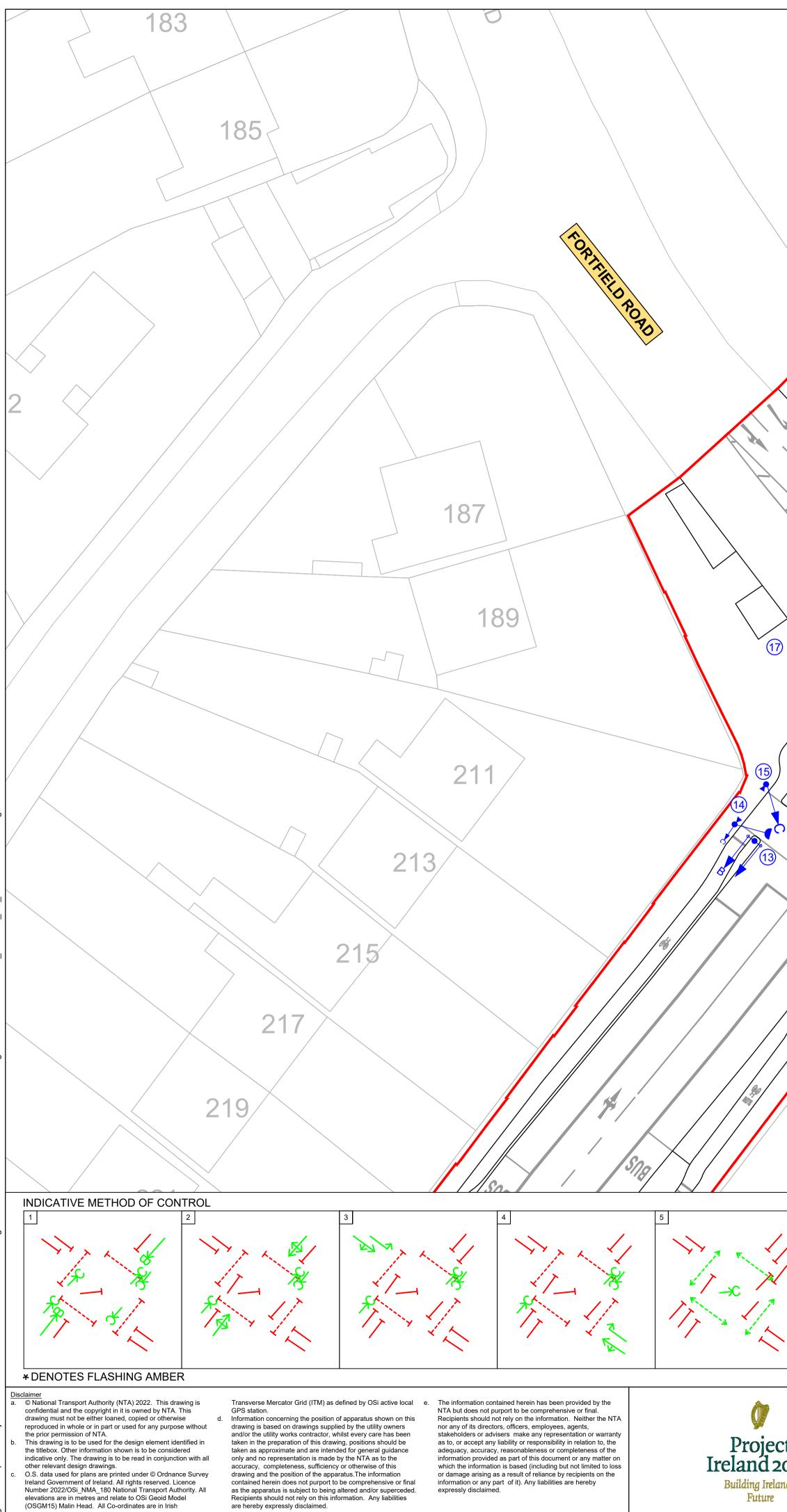




DO NOT SCALE USE FIGURED DIMENSIONS ONLY



DO NOT SCALE USE FIGURED DIMENSIONS ONLY



	I (Údarás Náisiúnta Iompair National Transport Authority	
	Rev Date M01 27/01/2023		Description ISSUE FOR PHASE 4: PLA		NTA	A
	Rev Date	Drn Chk'd App'd	Description	Client		Engineering Desig
	/					0
		/				TRPT .
						ADAT HE
					B	
/						
				BUSHN PR		
				BUS		8
						\checkmark
SNg/ #						$\langle \rangle$
X					8	
Á		9 8				
			·/			
	7				6	, Ko
	^					Rec.
	\bigcirc		3 @			
\succ			4			
\swarrow			3			
	18			/ /		·
		2				
$\langle \rangle$						~
					P131T	NPLEOGUE ROAD
						RIEO
						GUERON

ct	
2040	
land's	

27/01/2023

Scale 1:250 @ A1 Drawn

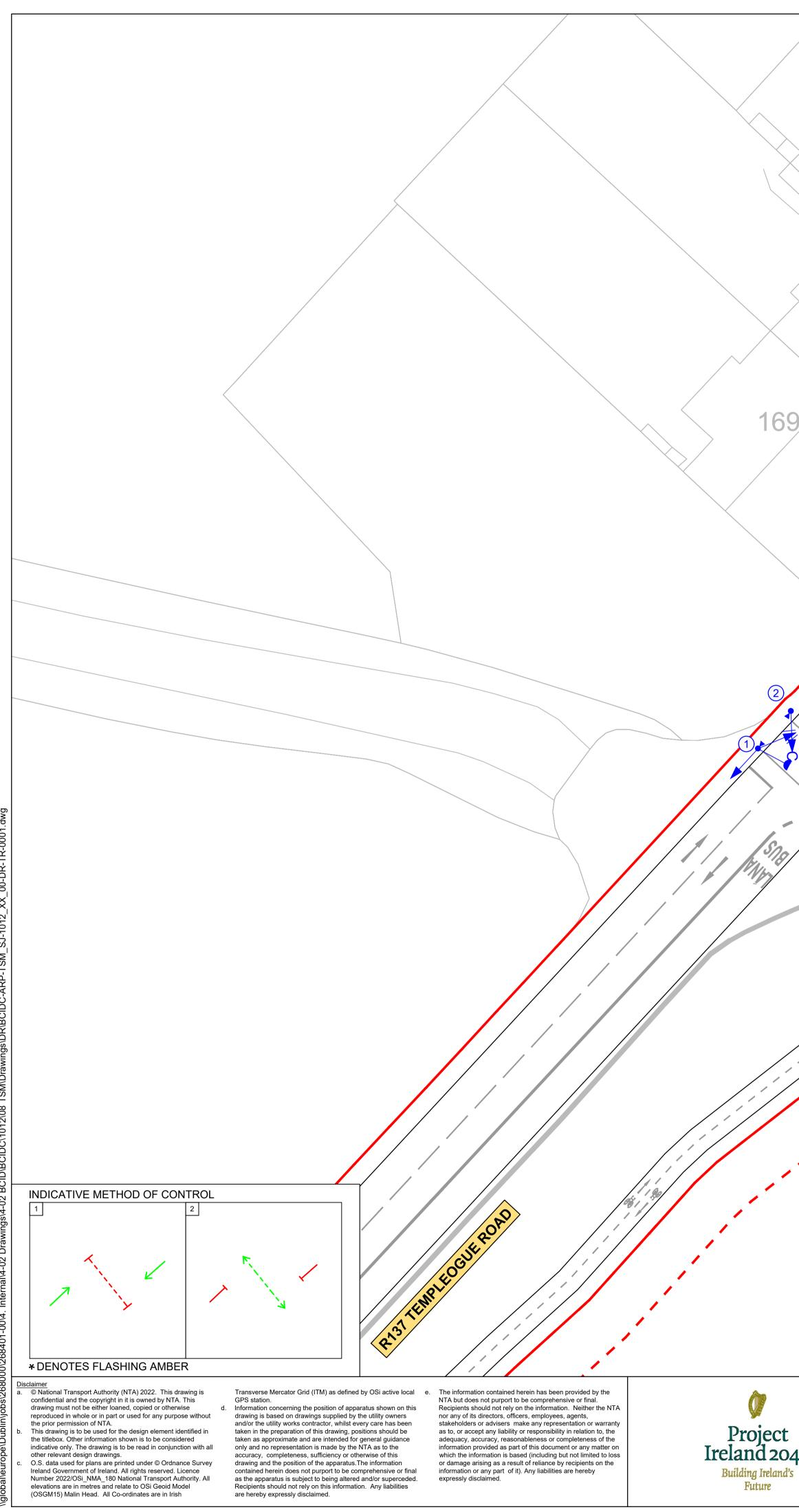
1:500@A3

GMcT

	08 1 30	LEGEND:				
,			TRAFFIC SIGN	AL HEADS:		
			RTS 001 PRIMA	ARY		
	/ / /	▶	RTS 001 SECO			
		> m	RTS 002 (D) PR	RIMARY	в	US
	\mathbf{X}	₽ ∞	RTS 002 (D) SE		в	US
		 C	RTS 007 (HIGH	LEVEL) PRIM	IARY	
\wedge		 ►c	RTS 007 (LOW	LEVEL) PRIM		
			RPC 004 PEDE	STRIAN HEAI	D	
			TRAFFIC SIGN	AL EQUIPMEI		
			PAN / TILT / ZO			
		Ð	TALL POLE (CC	TV/TRAFFIC	SIGNAL	S)
	、 、	••	PUSH BUTTON	UNIT		
		\otimes	POLE NUMBER	ł		
		•	POLE (STANDA	RD HEIGHT)		
			GENERAL:			
			SITE BOUNDAF	RY LINE		
\sim			TEMPORARY L	AND ACQUIS	SITION	
1 /						
	\rightarrow /					
// .						
Ň,	$\langle 3 \rangle$					
$\langle \rangle$						
6.//						
S						
((,						
	4					
	5					
$\rangle \rangle \rangle$						
$// \searrow $						
//	$\langle \rangle$					
	\rangle \backslash \checkmark \checkmark					
	\sim					
9 <	\rightarrow					
	\rangle \land \land					
	$\langle \rangle$					
-						
\setminus						
	1					
	$\langle \rangle$					
5.0 10.0	15.0 20.0 25.0m					
SCALE 1:250 @	@ A1; 1:500 @ A3					
	Programme Title					
	CORE BUS CORRID	ONNECTS DI ORS INFRAS		WORKS		
JP	Drawing Title					
	TEMPLEOGUE / RATHFARNHAM JUNC	TO CITY CENTRE		RIDOR SCH	EME	
Approved DC	TEMPLEOGUE R	DAD / FORTFIELD	ROAD JUNCTIO			
.00	Drawing File Name BCIDC-ARP-TSM_SJ-1012_XX_00	-DR-TR-0044	Sheet Number 44 of 47	Status A	Rev M0	1

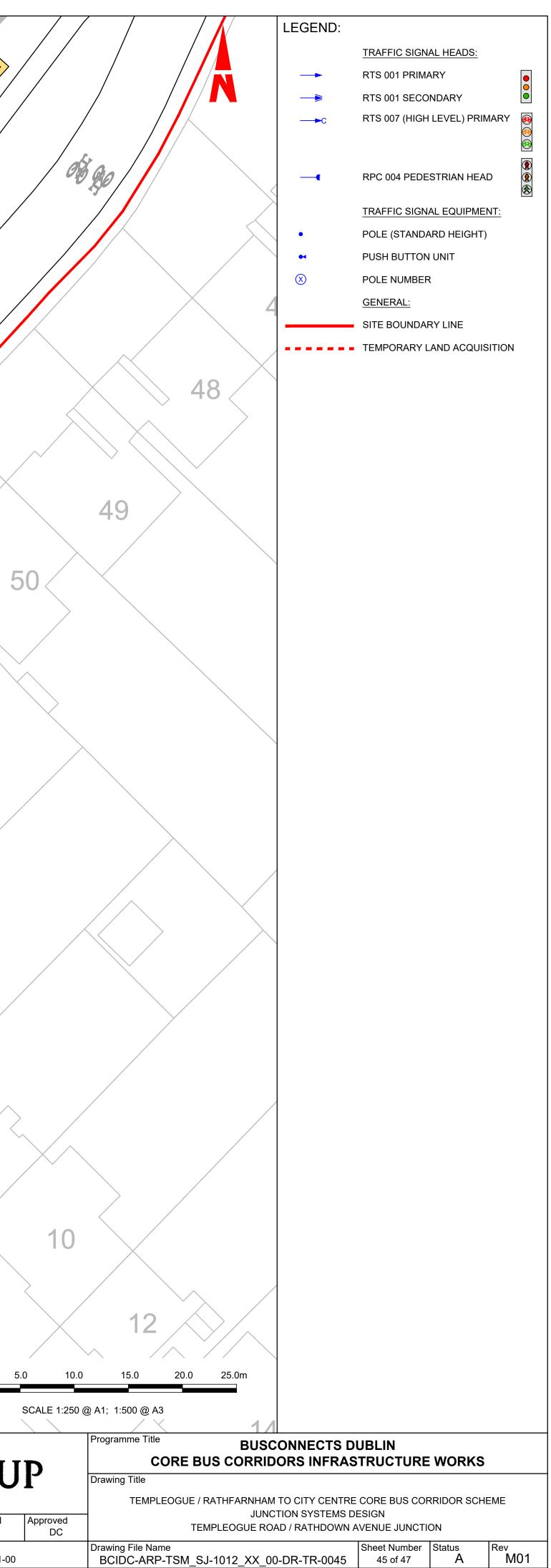
Checked

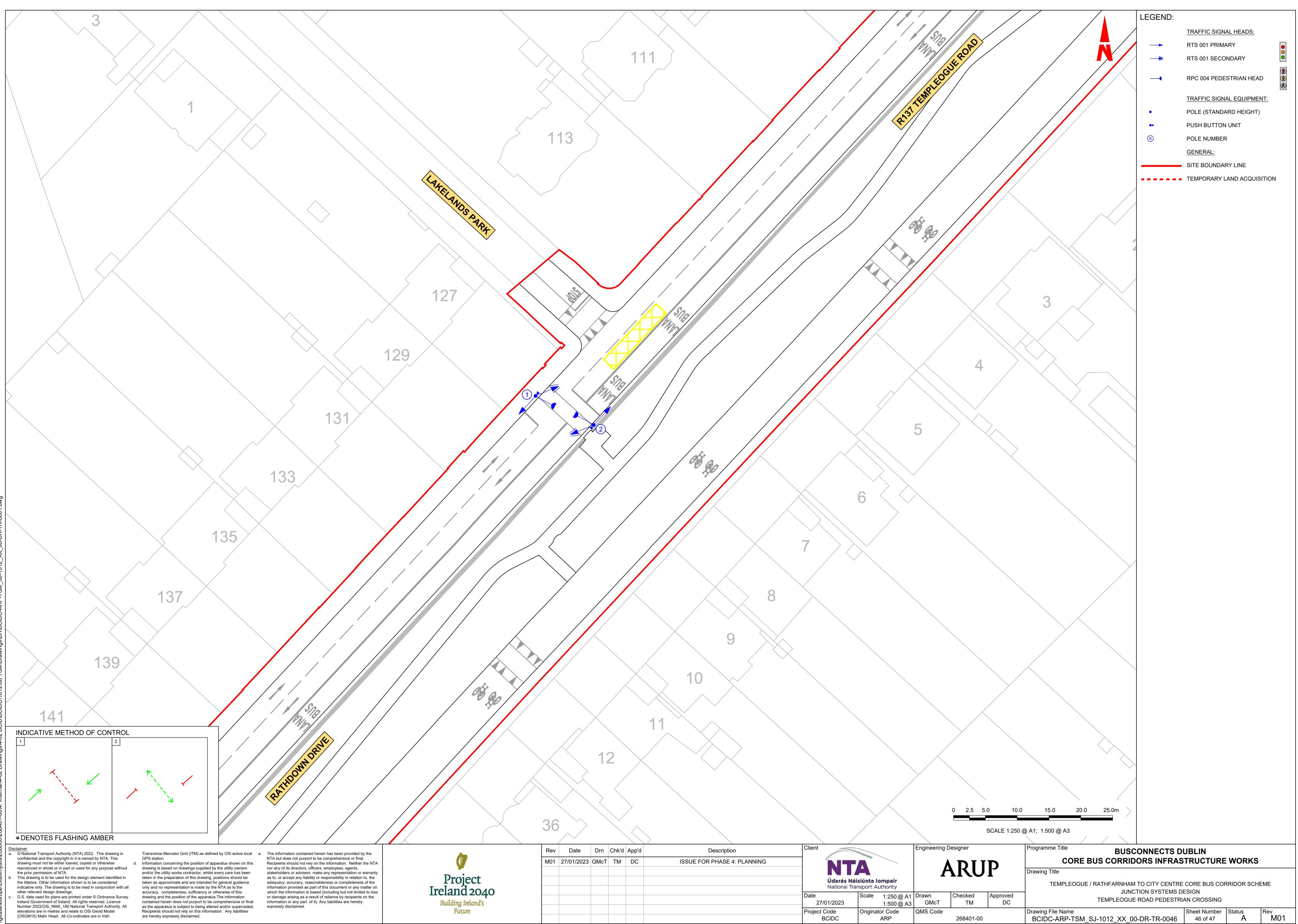
ТМ



\wedge				
				PATHOOMM DRIVE
				SPIN
				with
	163			J.DO
\frown				2. AT
$\langle \rangle$				♥ / /
	165			
	\times			
				′ <u> </u>
	7			
16		Sng/		$\land \land $
\searrow			\rangle ///	
\times			\setminus / / /	
<u>59</u> , / /		1 Bus	$\sum / /$	
		////	$ \land \land$	
/	Sng i	Sng /		/
		Mrs /		\langle
				\backslash
	Busi [i]		di la	\times
$\langle \rangle$			18 30 /	$\langle \rangle$
) ×
				, ,
· \ Y ~ \				/
	3 3			
4				
8/	XANN /	2	\sim	
		λ		
				^
				\sim /
			\times	
		RATHDOMN AVENU		
		On		
		- ALA		<
		ENC.		8
1				
				$\langle \langle \rangle$
			L FA	
				0 2.5
				1
	Rev Date Drn Chk'd App'd	Description	Client	Engineering Designer
	M01 27/01/2023 GMcT TM DC	ISSUE FOR PHASE 4: PLANNING	NTA	ARU

	Rev	Date	Dm	Crik d	App a	Description					0
	M01	27/01/2023	GMcT	ТМ	DC	ISSUE FOR PHASE 4: PLANNING		-			DI
										I AKU	
0							Údarás Náisiúnta Iompair National Transport Authority				
.0							Date	Scale	1:250@A1	Drawn	Checked
							27/01/2023		1:500@A3		ТМ
							Project Code	Originat	or Code	QMS Code	•
							BCIDC		ARP		268401-00





ТМ	DC	ISSUE FOR PHASE 4: PLANNING		isiúnta lompair Insport Authority	ŀ	ARU	Ρ
			Date 27/01/2023	Scale 1:250 @ A1 1:500 @ A3		Checked TM	Appr
			Project Code BCIDC	Originator Code ARP	QMS Code	268401-00	
			DO NO	T SCALE USE FIG	URED DIME	INSIONS ON	ILY

